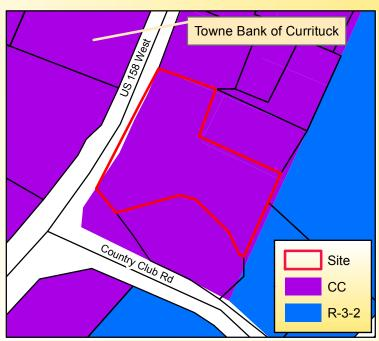
Kramer et al, c/o the Rich Company - Camden County, North Carolina



Aerial Photography



Zoning



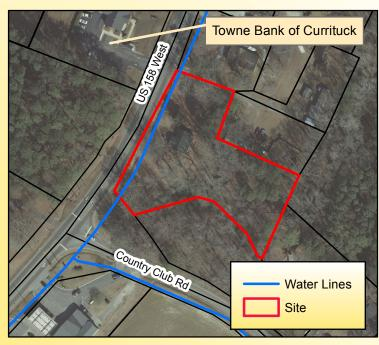
1:2,400



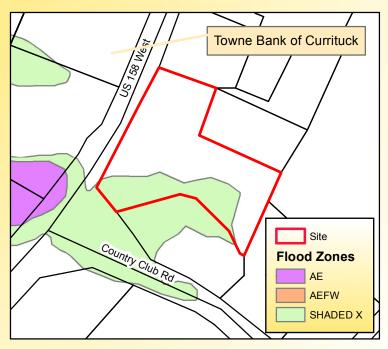
Produced by the Camden County Planning Department (Laura Konwinski) December 14, 2011

Source - Camden County
Planning Department
Projection - Lambert
Conformal Conic





Aerial Photography and Infrastructure



Flood Zones