## Camden County Board of Commissioners Regular Meeting April 6, 2020; 7:00 PM Historic Courtroom Camden, North Carolina

#### **MINUTES**

The regular meeting of the Camden County Board of Commissioners was held on April 6, 2020 in the Historic Courtroom, Camden, North Carolina. Due to Gov. Roy Cooper's executive order limiting public gatherings to no more than 10 people to reduce the spread of COVID-19, the meeting was streamed live for the benefit of the media and public. Citizens were invited to submit public comments by sending their remarks via email to the Clerk to the Board. Comments submitted were to be read by the Chairman during the live meeting and entered into the Public Record. In order to abide by the Governor's order, the County Manager limited the number of staff present at the meeting and presented the departmental reports.

#### WELCOME & CALL TO ORDER

The meeting was called to order by Chairman Tom White at 7:00 PM. Also Present: Commissioners Randy Krainiak and Ross Munro. Vice Chairman Clayton Riggs was absent. Commissioner Garry Meiggs arrived at 7:03.

## INVOCATION & PLEDGE OF ALLEGIANCE

Commissioner Ross Munro gave the invocation and led in the Pledge of Allegiance.

### ITEM 1. PUBLIC COMMENTS

None.

#### ITEM 2. CONFLICT OF INTEREST DISCLOSURE STATEMENT

Clerk to the Board Karen Davis read the Conflict of Interest Disclosure Statement.

#### ITEM 3. CONSIDERATION OF THE AGENDA

The agenda was amended to include a presentation by the County Manager on COVID-19.

#### Motion to approve the agenda as amended.

RESULT: PASSED [3-0]
MOVER: Ross Munro

AYES: White, Munro, Krainiak

**ABSENT:** Riggs, Meiggs

### **COVID-19 UPDATE**

County Manager Ken Bowman gave an update on COVID-19 and presented the following:

#### What is Coronavirus Disease 2019 (COVID-19)?

Coronavirus disease 2019 (COVID-19) is a respiratory illness that can spread from person to person. The virus that causes COVID-19 is a unique coronavirus that was first identified during an investigation into an outbreak in Wuhan, China. Reported illnesses have ranged from mild symptoms to severe illness and death for confirmed coronavirus disease 2019 (COVID-19) cases.

As of 11 a.m. on April 6, 2020 Albemarle Regional Health Services (ARHS) is reporting lab confirmed positive cases of COVID -19 across the region. Case counts include: Pasquotank – 8, Perquimans – 2, Camden – 0, Chowan – 1, Currituck – 2, Bertie – 7, Gates – 2, Hertford – 4.

In North Carolina, there are currently 2,870 cases of COVID-19 in 89 counties. Public health interventions are and will continue to be an important tool to reduce transmission and prevent the spread of COVID-19. ARHS and Camden County is continuing to ask our citizens to be vigilant in practicing preventive and safety measures that will help prevent the spread of the virus.

These precautions include:

- Avoid close contact with people who are sick.
- Avoid touching your eyes, nose, and mouth.
- Stay home when you are sick.
- Cover your cough or sneeze with a tissue, then throw the tissue in the trash.
- Clean and disinfect frequently touched objects and surfaces using a regular household cleaning spray or wipe.
- Wash your hands often with soap and water for at least 20 seconds, especially after going to the bathroom; before eating; and after blowing your nose, coughing, or sneezing. If soap and water are not readily available, use an alcohol-based hand sanitizer with at least 60% alcohol. Always wash hands with soap and water if hands are visibly dirty.
- Practice social distancing; stay at least six feet away from others, avoid unnecessary travel, avoid handshakes, hugs and other close contact

To slow the spread of COVID-19 and reduce the number of people infected, communities should follow the guidance set by local, state, and federal officials to reduce frequency of contact and increase physical distance between persons, thereby reducing the risks of person-to-person transmission.

There is currently no vaccine to prevent coronavirus disease 2019 (COVID-19). The best way to prevent illness is to avoid being exposed to this virus. The virus is thought to spread mainly from person-to-person.

- Between people who are in close contact with one another (within about 6 feet).
- Through respiratory droplets produced when an infected person coughs, sneezes or talks.
- These droplets can land in the mouths or noses of people who are nearby or possibly be inhaled into the lungs.
- Some recent studies have suggested that COVID-19 may be spread by people who are not showing symptoms.

Call your doctor: If you think you have been exposed to COVID-19 and develop a fever and symptoms, such as cough or difficulty breathing, call your healthcare provider for medical advice. The bottom line is to be vigilant and stay safe.

## South Camden Water & Sewer District Board of Directors

Chairman White recessed the meeting of the Board of Commissioners and called to order the South Camden Water & Sewer District Board of Directors Meeting.

Public Comments - None

Consideration of the Agenda

#### Motion to approve the agenda as presented.

RESULT: PASSED [4-0]
MOVER: Randy Krainiak

**AYES:** White, Munro, Krainiak, Meiggs

**ABSENT:** Riggs

**New Business** 

A. Monthly Report – Ken Bowman

# South Camden Water & Sewer Board Monthly Work Order Statistics Report

Period: February 2020

	Submitted Work Orders	Completed Work Orders	Percentage Completed	Status of Uncompleted Work Orders
Water/Distribution	47	47	100%	0
Sewer/Collection	1	1	100%	0

Locates:

Water Line: 92 Sewer Line: 6

Water & Sewer, same ticket:0

Hydrant flow test:0

Public Works Director Notes/Comments: Ten work orders have been checked for accuracy.

Water treated at the water treatment plant in February: 13,742.380 gallons

Daily average water usage for February: 473,875 gallons per day

Current treatment capacity at the water treatment plant: 720,000 gallons per day

	SOUTH CAMDEN WATER &	SEWER BOARD							
	MONTHLY WATER STATIST	CS REPORT							
Date	Work Orders Submitted	Percentage Complete	Uncompleted	Water/Distribution	Sewer/Collection	Water Locates	Sewer Locates	Water/Sewer Locate	Hydrant Flow Test
2019									
Feb	63	100%	0%	63	0	180	11	1	9
March	104	100%	0%	103	1	153	8	4	27
April	106	100%	0%	104	2	99	10	44	13
May	87	100%	0%	85	2	126	8	12	11
June	75	100%	0%	75	0	58	9	6	9
July	112	100%	0%	109	3	63	5	0	57
August	104	100%	0%	102	2	131	21	1	27
Sept	82	100%	0%	80	2	131	20	4	0
Oct	99	100%	0%	97	2	2.57	10	5	0
Nov	144	100%	0%	143	1	275	6	2	0
Dec	80	100%	0%	80	0	106	7	1	0
2020									
Jan	111	100%	0%	110	1	47	8	9	0
Feb	48	100%	0%	47	1	92	6	0	0

## Motion to approve the monthly report as presented.

RESULT: PASSED [4-0]
MOVER: Ross Munro

**AYES:** White, Munro, Krainiak, Meiggs

**ABSENT:** Riggs

There being no further matters for discussion Chairman White called for a motion to adjourn.

## Motion to adjourn South Camden Water & Sewer Board of Directors.

RESULT: PASSED [4-0]
MOVER: Garry Meiggs

AYES: White, Riggs, Munro, Krainiak

**ABSENT:** Riggs

Chairman White reconvened the Board of Commissioners.

#### ITEM 4. PUBLIC HEARING

A. Ordinance 2020-01-01: Rezoning Application for Clarann Mansfield

## Motion to open the Public Hearing for Ordinance 2020-01-01 Rezoning Application for Clarann Mansfield.

RESULT: PASSED [4-0]
MOVER: Randy Krainiak

AYES: White, Munro, Krainiak, Meiggs

**ABSENT:** Riggs

Zoning Officer Dave Parks presented the application and Staff Report to the Board.

Applicant is requesting to rezone one acre (where house is located) of her approximately 18-acre parcel located at 146 Belcross Road from Working Lands (WL) to Suburban Residential (SR) to preserve as much farmland as possible. Current zoning (WL) requires minimum density of 5 acres when subdividing. Neighborhood meeting held January 14, 2020 with no opposition. Although the request can be construed as spot zoning, the property is located in an area that is supported by both the CAMA and Comprehensive Plans Future Land Use Maps as suburban residential development. The application for rezoning was heard by the Camden County Planning Board at their February 19, 2020 meeting and after discussion with applicant and staff, Planning Board made the following motions: Both motions passed on a 6-0 vote.

Consistency statement: The requested zoning change is consistent with both the CAMA and Comprehensive Future Land Use Maps that reflect allowing higher density residential development in targeted areas of the County.

Excerpt from Comprehensive Plan – Vision Statement

"New development will be focused within targeted core areas to breathe new life into established county villages and to efficiently use existing and planned infrastructure and public resources. New housing choices will be made available to serve families, young professionals, and retirees. Rural areas will maintain prominence in the county, and will continue to serve agricultural and forestry production and low density residential development."

Motion for approval: Planning Board recommended approval of the Rezoning Application (UDO 2020- 01-16) to rezone one acre (house lot) of the 18 acres tract from Working Lands (WL) to Suburban Residential (SR).

#### STAFF REPORT

UDO 2020-01-16 Zoning Map Amendment

#### PROJECT INFORMATION

File Reference: Project Name: PIN: N/A 02-8935-02-96-7774

Applicant: Address: Clarann Mansfield 831 North Hwy 343 Camden, NC 27921 (252) 771-2400

Agent for Applicant: Address: Phone: Email:

Current Owner of Record: Applicant

Meeting Dates: 1/14/2020 2/19/2020

UDO 2020-01-16 Application Received: 1/21/2020
N/A By: David Parks, Permit Officer

Application Fee paid:

Completeness of Application: Application is generally complete

- Documents received upon filing of application or otherwise included:

  A. Rezoning Application

  C. GiS Aerial, Current zoning, Comprehensive Plan Future Land Use and CAMA Land Use Plan Suitability Maps

  P. Neighborhood Mccing Comments

  E. Zoning Comparison WL and SR

REQUEST: Rezone approximately 1 acre from Working Lands (WL) to Suburban Residential (SR) on property located at 146 Belcross Road in Courthouse Township.

From Working Lands (WL) Article 151,3,5,2 (Purpose Statement)

The Working Lands (WL) district is established to accommodate agriculture, agriculturally-related uses, and limited forms residential development at very low densities in rural portions of the County. The district is primaryly intended to preserve and proteot bran false farms and resource lands for current or future agricultural use as well as to proteot the rural character of the area. One of the primary tools for character protection is the requirement to configure residential subdivisions of more than five lots as

conservation subdivisions. The conservation subdivision approach seeks to minimize the visibility of new residential development from adjacent readways through proper placement and screening, and allows farmers to capture a portion of the land's development potential while continuing to farm. Conservation subdivisions allow a portion of a tract or site to be developed with single-family detached homes while the balance of the site is left as sener-vation or agricultural land. The district also accommodates a wide range of agricultural and agricultural-related uses like "agri-tourism" as well as service and support uses to the treal community, including day care, educational uses, public safety facilities, parks, and utility features.

To: Suburban Residential (SR) Article 151.3.5.4 (Purpose Statement)

The Suburbun Residential (SR) district is the County's primary district for suburbun residential neighborhoods located along primary roadways, shoreline areas, and in locations bordering rural areas. The district has one-nexer minimum for mear equirement, which is the basic threshold size for lots with on-site wastewater systems. Use of the conservation subdivision configuration is optional for residential subdivision. While the district allows single-family detached homes, mobile homes on individual lots are prohibited. Nonconforming mebile homes may remain but may not be expanded or replaced with another mebile home. The district accommodates couperstrain uses, willties, as well as various neighborhood-supporting institutional uses such as parks, schools, and public safety facilities. District regulations discourage uses that interfere with the development of residential neighborhoods or that are detrimental to the suburban nature of the district.

### SITE DATA

Lot size: Flood Zone: Zoning District(s): Existing Land Uses: Approximately 18 acres. X Working Lands (WL) Farmland with House

 
 Adjacent Zoning
 & Uses:
 South

 Zoning
 Light Industrial (LI)
 Working Lands (WL)

 Use & size
 Farmland Residential lot
 Farmland
 East West
Light Industrial (LI) Working Lands (WL)
Commercial/Farmland Housing/Farmland

Proposed Use(s): Cut the house out on one acre and continue to farm residual.

Description/History of property: Property is located adjacent to Courthouse Core Village off Country Belcross Road. Property has been in the family and farmed for generations.

#### ENVIRONMENTAL ASSESSMENT

Streams, Creeks, Major Ditches:
Distance & description of nearest outfall: It appears the property drains to the north out to Sawyers
Creek.

#### INFRASTRUCTURE & COMMUNITY FACILITIES

Water Water lines are located adjacent to property along Belcross Road.

Sewer Not available.

South Camdon Fire District.

If only cutting out house from farm, impact on schools already calculated...

Traffic No impact.

#### PLANS CONSISTENCY

#### CAMA Land Use Plan Policies & Objectives:

Consistent 🗵 Inconsistent

The CAMA Land Use Plan was adopted by the Camden County Board of Commissioners on April 4, 2005. The proposed zoning change is consistent in that the Future Land Use Maps has property identified as Low Density Residential on 1-2 acres or greater.

#### 2035 Comprehensive Plan

Consistent 🗵 Inconsistent 🗆

The proposed zoning change is consistent with the County's Comprehensive Plan (Adopted 2012) as Future Land Uso Map as it shows the property to be Rural Residential.

#### PLANS CONSISTENCY - cont.


#### Comprehensive Transportation Plan


Consistent ⊠ Inconsistent □

Property abuts Belcross Road.

#### Other Plans officially adopted by the Board of Commissioners

N/A





Chairman Tom White opened the floor for public comments. There were no public comments.

## Motion to close the Public Hearing.

RESULT: PASSED [4-0]
MOVER: Garry Meiggs

AYES: White, Riggs, Munro, Krainiak

**ABSENT:** Riggs

## Motion to add Ordinance 2020-02-01 to New Business as Item 5.D.

RESULT: PASSED [4-0]

MOVER: Ross Munro

AYES: White, Munro, Krainiak, Meiggs

**ABSENT:** Riggs

## ITEM 5. NEW BUSINESS

## A. Tax Report – Ken Bowman

## MONTHLY REPORT OF THE TAX ADMINISTRATOR TO THE CAMDEN COUNTY BOARD OF COMMISSIONERS

## **OUTSTANDING TAX DELINQUENCIES BY YEAR**

YEAR	REAL PROPERTY	PERSONAL PROPERTY
2019	440,266.02	39,873.80
2018	80,202.62	2,837.60
2017	29,158.21	2,835.49
2016	14,536.74	1,904.40
2015	9,582.97	944.99
2014	11,790.84	1,228.71
2013	8,113.09	4,851.16
2012	6,428.80	7,734.37
2011	4,674.61	6,296.77
2010	4,149.58	4,642.02

TOTAL REAL PROPERTY TAX UNC	COLLECTED	608,903.48
TOTAL PERSONAL PROPERTY UN	COLLECTED	73,149.31
TEN YEAR PERCENTAGE COLLEC	TION RATE	99.10%
COLLECTION FOR 2020 vs. 202	19	1,324,483.59 vs. 402,544.16
LAST 3 YEARS PERCENTAGE COL	LECTION RATE	
2019	93.76%	
2018	98.90%	
2017	99.55%	

## **EFFORTS AT COLLECTION IN THE LAST 30 DAYS** ENDING January 2020 BY TAX ADMINISTRATOR 18 NUMBER DELINQUENCY NOTICES SENT 5 FOLLOWUP REQUESTS FOR PAYMENT SENT 2 NUMBER OF WAGE GARNISHMENTS ISSUED 8 NUMBER OF BANK GARNISHMENTS ISSUED NUMBER OF PERSONAL PHONE CALLS MADE BY TAX ADMINISTRATOR TO DELINQUENT TAXPAYER 0 NUMBER OF PERSONAL VISITS CONDUCTED (COUNTY OFFICES) 0 PAYMENT AGREEMENTS PREPARED UNDER AUTHORITY OF TAX ADMINISTRATOR NUMBER OF PAYMENT AGREEMENTS RECOMMENDED TO COUNTY ATTORNEY 0 NUMBER OF CASES TURNED OVER TO COUNTY ATTORNEY FOR COLLECTION (I.D. AND STATUS) o REQUEST FOR EXECUTION FILES WITH CLERK OF COURTS o NUMBER OF JUDGMENTS FILED

## 30 Largest Unpaid - Real

oll	Parcel Number	Unpaid Amount	YrsDlq	Taxpayer Name	City	Property Address
	02-8934-01-17-4778.0000		1		CAMDEN	152 158 US W
	01-7989-00-01-1714.0000	7,418.60	10	LARRY G. LAMB SR CHARLES MILLER HEIRS	SOUTH MILLS	HORSESHOE RD
	01-8929-00-34-2503.0000	7.166.08	ĩ	STONEBRIAR COMMERCIAL FINANCE	SOUTH MILLS	HORDHOHOE RD
	03-8943-02-65-7700.0000	6,565.85 5,567.30 5,133.98	1	BRUCE TIMOTHY WARREN	SHILOH	131 COOKS LANDING RI
	02-8934-01-18-8282.0000	5,567.30	1	BRIDGET CARTWRIGHT JOHNSON	CAMDEN	144 158 US W
	03-8899-00-16-2671.2425	5,133.98	1 1 2 1	SPRING LOTUS LLC	SHILOH	141 EDGEWATER DR
	02-8934-01-18-6001.0000	4,970.13	ī	LINDA SUE LAMB HINTON	CAMDEN	150 158 US W
	02-8935-02-66-7093.0000	4,702.59	2	B. F. ETHERIDGE HEIRS	CAMDEN	158 US E
	02-8944-00-87-7021.0000	4,473.72	ī	MARK M. BRIGMAN SR & LISA L.	CAMDEN	175 MCKIMMEY RD
	03-8899-00-45-2682.0000	3,839.99	10	SEAMARK INC.	SHILOH	HOLLY RD
	02-8944-00-36-1417.0000	3,816.88	-i	ROSA ALICE FEREBEE HEIRS	CAMDEN	165 IVY NECK RD
	03-8972-00-54-4332.0000	3.764.55	ī	GILBERT WAYNE OVERTON &	SHILOH	1330 343 HWY S
	03-8953-00-89-0192.0000	3,764.55 3,383.51	ī	TANYA W BARCLIFT	SHILOH	269 TROTMAN RD
	02-8944-00-75-7172.0000	3,376.93	ī	TANYA W BARCLIFT KIM SAWYER WILLIAM DAVID BYRUM	CAMDEN	110 MILL DAM RD N
	03-9809-00-23-8838.0000	3,325.38	î	WILLIAM DAVID BYRUM	CAMDEN SHILOH CAMDEN CAMDEN	112 HIGH RD
	02-8934-01-18-8072.0000	3,234.74	î	ARNOLD AND THORNLEY, INC.	CAMDEN	146 158 US W
	02-8944-00-51-7111.0000	3,065.60	ī	FLOYD & JUNE T. ETHERIDGE	CAMDEN	110 BILLETS BRIDGE H
	01-7090-00-64-6040.0000	2,949.86	ī	LINTON RIDDICK	SOUTH MILLS	129 LILLY RD
	02-8935-01-08-8786.0000	2,940.10	ī	LINWOOD GREGORY	CAMDEN	253 SLEEPY HOLLOW RI
	02-8934-01-29-4617.0000	2,923.24	ī	JAMES B. SEYMOUR ETAL	CAMDEN	112 158 US W
	02-8945-00-41-2060.0000	2 922 52	ī	LASELLE ETHERIDGE SR. HEIRS	CAMDEN	168 BUSHELL RD
	02-8943-01-17-4388.0000	2 909 12	ī		CAMDEN	301 JAPONICA DR
	01-7081-00-52-7312.0000	2,905.42	Ť	THOMAS REESE WILLIAM K. COLONNA	SOUTH MILLS	256 CULPEPPER RD
	02-8923-00-19-3774.0040	2,909.12 2,805.98 2,720.76 2,716.91	1	NMJ PROPERTIES LLC	CAMDEN	431 .158 US W
	02-8944-00-99-1027.0000	2,720.70	2	JOHNNIE MERCER HEIRS	CAMDEN	MCKIMMEY RD
	03-8973-00-22-3033.0000	2,660.14	1	TAYLOR LEIGH PROPERTIES LLC	SHILOH	
	01-7090-00-64-4058.0000	2,572.41	÷	GODFREY RIDDICK	SUITOU	899 SANDY HOOK RD
	01-7999-00-62-3898.0000	2,568.65	+	GODFREY RIDDICK MICHAEL ASKEW JACKIE E BAILEY	SOUTH MILLS	131 LILLY RD
	01-7997-00-75-4295.0000	2,537.15	+	TACKIE E DATIEN	SOUTH MILLS	257 A OLD SWAMP RD
	02-8934-03-31-9750.0000		+	CARCIUM MCDANIEI	SOUTH MILLS	100 ROBIN CT W
	02-0334-03-31-9/50.0000	2,531.82	T	CAROLYN MCDANIEL	CAMDEN	195 COUNTRY CLUB RD

## 30 Oldest Unpaid - Real

Roll	Parcel Number	YrsDlq	Unpaid Amount	Taxpayer Name	City	Property Address
2	01-7989-00-01-1714.0000 03-8899-00-45-2682.0000 01-7080-00-62-1977.0000 03-8952-00-95-8737.0000 03-8943-04-93-8214.0000 01-7888-00-91-0179.0001 01-7989-00-32-3510.0000 01-7989-00-32-3510.0000 01-7989-04-60-1568.0000 01-7989-04-60-1568.0000 01-7989-04-60-1568.0000 01-7989-04-60-1954.0000 01-7995-00-60-5052.0000 01-7995-00-60-5052.0000 02-8935-00-13-7846.0000 03-8800-00-61-1968.0000 01-7090-00-95-5262.0000 03-8880-00-61-1968.0000 03-8880-00-84-0931.0000	10	7,418.60	CHARLES MILLER HEIRS SEAMARK INC.	SOUTH MILLS	HORSESHOE RD
3	03-8899-00-45-2682.0000	10	3,839.99	SEAMARK INC.	SHILOH	HOLLY RD
2	01-7080-00-62-1977.0000	10	2,034.38			
₹	03-8952-00-95-8737.0000	10	2,032.30	AUDREY TILLETT	SHILOH	171 NECK RD
	03-8943-04-93-8214.0000	10	1,987.78	L. P. JORDAN HEIRS	SHILOH	108 CAMDEN AVE
1	01-7988-00-91-0179.0001	10	1,929.64	THOMAS L. BROTHERS HEIRS	SOUTH MILLS	
	01-7999-00-32-3510.0000	10	1,856.74	LEAH BARCO	SOUTH MILLS	195 BUNKER HILL RD
	01-7999-00-12-8596.0000	10	1,787.55	MOSES MITCHELL HEIRS	SOUTH MILLS	165 BUNKER HILL RD
	01-7989-04-60-1568.0000	10	945.00	EMMA BRITE HEIRS	SOUTH MILLS	116 BLOODFIELD RD
	01-7989-04-60-1954.0000	10	922.16	CHRISTINE RIDDICK	SOUTH MILLS	105 BLOODFIELD RD
	01-7090-00-60-5052.0000	10	777.91	JOE GRIFFIN HEIRS	SOUTH MILLS	117 GRIFFIN RD
	02-8936-00-24-7426.0000	10	670.53	BERNICE PUGH	CAMDEN	113 BOURBON ST
	03-9809-00-24-6322.0000	1.0	636.33	DAVID B. KIRBY	SHILOH	499 SAILBOAT RD
	02-8955-00-13-7846.0000	1.0	583.82	MARIE MERCER	CAMDEN	IVY NECK RD
-	03-8980-00-61-1968.0000	10	313.93	SANDERS CROSSING OF CAMDEN CO AUDREY TILLETT L. P. JORDAN HEIRS THOMAS L. BROTHERS HEIRS LEAH BARCO MOSES MITCHELL HEIRS EMMA BRITE HEIRS CHRISTINE RIDDICK JOE GRIFFIN HEIRS BERNICE PUGH DAVID B. KIRBY MARIE MERCER WILLIAMSBURG VACATION JOHN F. SAWYER HEIRS CARL TEUSCHER MICHAEL OBER ELIZABETH LONG TODD ALLEN RIGGS CECIL BARNARD HEIRS CRISTOPHER FROST-JOHNSON	SHILOH	CAMDEN POINT RD
	01-7090-00-95-5262.0000	10	253.12	JOHN F. SAWYER HEIRS	SOUTH MILLS	OLD SWAMP RD
	03-8980-00-84-0931.0000	Τ0	252.86	CARL TEUSCHER	SHILOH	218 BROAD CREEK RD
	03-9809-00-45-1097.0000	10	201.43	MICHAEL OBER	SHILOH	CENTERPOINT RD
	03-8899-00-37-0046.0000	10	152.13	ELIZABETH LONG	SHILOH	HIBISCUS
	03-9809-00-17-2462.0000	10	138.72	TODD ALLEN RIGGS	SHILOH	LITTLE CREEK RD
	03-8962-00-04-9097.0000	9	2,509.41	CECIL BARNARD HEIRS	SHILOH	NECK RD
	03-8990-00-64-8379.0000 02-8935-01-07-0916.0000	9	1,088.57	CHRISTOPHER FROST-JOHNSON	SHILOH	LITTLE CREEK RD
	03-8962-00-70-7529.0000	9	846.93	ROSETTA MERCER INGRAM	CAMDEN	227 SLEEPY HOLLOW F
	01-7989-04-90-0938.0000	9	674.58	MARY SNOWDEN	SHILOH	WICKHAM RD
	03-8962-00-60-7648.0000	9	629.27	DORIS EASON	SOUTH MILLS	1352 343 HWY N
	03-8965-00-37-4242.0000	9	281.11	FRANK WRIGHT ETAL	SHILOH	WICKHAM RD
	01-7091-00-64-6569.0000	8	252.86 201.43 152.13 138.72 2,509.41 1,088.57 846.93 674.58 629.27 281.11 2,099.04 1,385.62 427.31	COLD ALLEN RIGGS CECIL BARMARD HEIRS CHRISTOPHER FROST-JOHNSON ROSETTA MERCER INGRAM MARY SNOWDEN DORIS EASON FRANK WRIGHT ETAL DORA EVANS FORBES CLARENCE D. TURNER JR. OCTAVIA COPELAND HEIRS PETER BUTSAVAGE	SHILOH	352 SANDY HOOK RD
	03-8962-00-55-5300.0000	8	1,385.62	CLAKENCE D. TURNER JR.	SOUTH MILLS	STINGY LN
	03-8899-00-36-1568.0000	8	427.31	OCTAVIA COPELAND HEIRS	SHILOH	457 NECK RD
-	03-0033-00-36-1360.0000	8	400.52	PETER BUTSAVAGE	SHILOH	HIBISCUS RD

## 30 Largest Unpaid – Personal

oll	Parcel Number	Unpaid Amount	YrsDlq	Taxpayer Name	City	Property Address
	0002182	Unpaid Amount  22,340.36 2,183.53 2,108.74 859.53 792.09 673.59 663.65 6553.15 618.22 569.40 517.95 497.77 483.28 453.90 431.34 424.32 414.72 411.11 403.85 343.85 343.85 343.85 328.87 288.99 288.89 225.6.21 242.92 242.92 241.239.04 239.04	1	ACADEMI TRAINING CENTER LLC JOHN MATTHEW CARTER ACADEMI REAL ESTATE HOLDINGS HERBERT LEE BYRUM HENDERSON AUDIOMETRICS, INC. MICHAEL & MICHELLE STONE THIEN VAN NGUYEN JEFFREY EDWIN DAVIS LESLIE ETHERIDGE JR PAM BUNDY ADAM D. & TRACY J.W. JONES PAUL BEAUMONT	MOVOCK	OEU DIMOTH BIDGE DO
	0001709	2,183,53	10	JOHN MATTHEW CARTER	CAMDEN	150 150 DIN KIDGE KD
	0002140	2,108,74	Ťi	ACADEMI PEAL ESTATE HOLDINGS	MOVOCK	OEU DIDDIN DIDGE DE
	0001591	859 53	ī	HERBERT LEE BYDIM	CAMDEN	DILLEGACE DULDCE DU
	0000295	792 09	ī	HENDERSON AUDIOMETRICS THE	CAMPENT	DIDDRILD BKIDGE KD
	0001104	673 59	3	MICHAEL & MICHELLE STONE	CUMDEN	107 DIDGE DOND
	0001046	663 65	ĕ	THIEN VAN NGIVEN	GUTIOU	100 EDGEMAMED DD
	0001538	653 15	10	TEFFORV FINANTO	CAMDEN	133 EDGEWALER DR
	0000738	618 22	-ă	LEGITE BOWIN DAVID	CAMDEN	431 150 US W
	0001072	569 40	10	DAM DINGY DESILE EINEKIDGE OK	CHILDEN	431 128 09 M
	0000297	517 05	7.0	YDYN D C ADYCA I M TOMBO	CAMDIAN	105 AARON DR
	0002924	197 77	ິ້	DAIT DEATMONT	CHILDIN	133 WALSTON LIN
	0001827	493 29	6	ENOTE DEMOTION I	CAMDEN	100 DEEKLIED IKT
	0002941	453.20	1	DADEDIG EDITORING ING	CAMDEN	431 158 US W
	0002194	433.30	÷	DAKKER'S INUCKING, INC	SHILLOH	108 SASSAFRAS LN
	0000466	404 30	2	DAVID DEE DALL UK	SHILUH	849 SANDY HOOK RD
	0001681	424.32	2	COUNTY WILLIAMS	CAMDEN	152 HWY 158 W
	0001230	414.74	0	SIEAE MITTITUMS	CAMDEN	150 158 HWY W
	0000846	411.11	8	JAMES NIE	SOUTH MILLS	101 ROBIN CT W
	0001546	403.65	Ť.	TOAN TRINH	SHILOH	229 SALLBOAT RD
	0003399	343.89	2	GEORGE ROWLAND	CAMDEN	431 158 US W
	0001694	302.87	,	JAIME ARMANDO ARIZAGA	SOUTH MILLS	182 CULPEPPER RD
	0001034	288.99	ğ	THOMAS B.THOMAS HEIRS	CAMDEN	150 158 HWY W
	0000772	288.86	5	CUSBY BAKER	SOUTH MILLS	114 BINGHAM RD
	0002154	285.59	4	AARON MICHAEL WHITE	SHILOH	849 SANDY HOOK RD
	0002134	456.21	1 7	ANDREW T. PAGE	CAMDEN	105 SMITH DR
	0002525	242.94	10	JAMI ELIZABETH VANHORN	SOUTH MILLS	612 MAIN ST
	0002525	239.04	Ţ	JOSEPH VINCENT CARDYN	SHILOH	260 ONE MILL RD
	0001952	238.91	8	LESLIE ETHERIDGE IR PAM BUNDY ADAM D. & TRACY J.W. JONES PAUL BEAUMONT KAREN BUNDY BARKER! S TRUCKING, INC DAVID LEE HALL JR LAMES OF CAMDEN STEVE WILLIAMS JAMES NYE TOAN TRINH GEORGE ROWLAND JAIME ARMANDO ARIZAGA THOMAS B. TROMAS HETRS COSBY BAKER AARON MICHAEL WHITE ANDREW T. PAGE JAMI ELIZABETH VANHORN JOSEPH VINCENT CARPYN SANDY BOTTOM MATERIALS, INC KEVIN & STACY ANDERSON WILLIAM ASHFUL LIVERMAN	SOUTH MILLS	319 PONDEROSA RD
	0000305	232.45	2	KEVIN & STACY ANDERSON	SHILOH	111 AARON DR
	0002369	219.21	1	WILLIAM ASHFUL LIVERMAN	SHILOH	158 WHARF RD

## 30 Oldest Unpaid – Personal

Roll	Parcel Number	YrsDlq	Unpaid Amount	Taxpayer Name	City	Property Address
	Parcel Number	10 10 10 10 10 10 10	2,183.53 663.65 653.15 618.22 569.40 483.28 242.94 161.46	TAXPAYET NAME  JOHN MATTHEW CARTER  THIEN VAN NGUYEN  JEFFREY EDWIN DAVIS  LESLIE ETHERIDGE JR  PAM BUNDY  KAREN BUNDY  JAMI ELIZABETH VANHORN  ALLIANCE NISSAN  CAREY FARMS, INCORPORATED  STEVE WILLIAMS  JAMES NYE  THOMAS B. THOMAS HEIRS  SANDY BOTTOM MATERIALS, INC  COSBY BAKER  DAVID LEE HALL JR  KEVIN & STACY ANDERSON  HENDERSON AUDIOMETRICS, INC.  LAMBS OF CAMDEN  TOAN TRINH  MARK SANDERS OVERMAN  CYNTHIA MAE BLAIN  MARSHA GAIL BOGGES  OCTAVIS BANKS III  MICHAEL & MICHELLE STONE  ADAM D. & TRACY J.W. JONES  ANA ALICIA MARTINEZ LOPEZ  GERALD WHITE STALLS JR  SHELLY MARTE AMMON	CAMDEN SHILOH CAMDEN CAMDEN SHILOH CAMDEN SOUTH MILLS CAMDEN SOUTH MILLS	150 158 HWY 133 EDGEWATER DR 431 158 US W 431 158 US W 105 AARON DR 431 158 US W 612 MAIN ST 158 HWY W 202 STARON CHURCH
<b></b>	0001681 0001230 0001694 0001952 0000772 0002194 0000905	8 8 8 7 5 5	414.72 411.11 288.99 238.91 288.86 431.34	STEVE WILLIAMS JAMES NYE THOMAS B.THOMAS HEIRS SANDY BOTTOM MATERIALS, INC COSBY BAKER DAVID LEE HALL JR KEVIN & STACY ADDEPSON	CAMDEN SOUTH MILLS CAMDEN SOUTH MILLS SOUTH MILLS SHILOH	150 158 HWY W 101 ROBIN CT W 150 158 HWY W 319 PONDEROSA RD 114 BINGHAM RD 849 SANDY HOOK RD S
P P P P P	0000295 0000466 0000846 0000385 0002921 0000770	4 4 4 4	792.09 424.32 403.85 121.17 120.68 108.00	HENDERSON AUDIOMETRICS, INC. LAMBS OF CAMDEN TOAN TRINH MARK SANDERS OVERMAN CYNTHIA MAE BLAIN MARSHA GAIL BOGIFS	CAMDEN CAMDEN SHILOH SHAWBORO SOUTH MILLS CAMDEN	330 158 HWY E 152 HWY 158 W 229 SAILBOAT RD 116 GARRINGTON ISLAN 122 DOCK LANDING LOC 276 BELCPOSS RD
P P P P P P P P	0002079 0001104 0000297 0002976 0002442 0001408 0000945	4 3 3 3 3 3	106.35 673.59 517.95 205.03 200.37 193.32 145.18	OCTAVIS BANKS III MICHAEL & MICHELLE STONE ADAM D. & TRACY J.W. JONES ANA ALICIA MARTINEZ LOPEZ GERALD WHITE STALLS JR SHELLY MARIE AMMON RAMONA F. TAZEWELL WILLIAM MICHAEL STONE	SOUTH MILLS CAMDEN CAMDEN SHILOH SOUTH MILLS SOUTH MILLS CAMDEN	262 OLD SWAMP RD 107 RIDGE ROAD 133 WALSTON LN 110 AARON DR 116 CHRISTOPHERS WAS 612 MAIN STREET 239 SLEEPY HOLLOW RI 130 MILL DAM RD S

## Motion to approve the tax report as presented.

RESULT: PASSED [4-0]
MOVER: Randy Krainiak

**AYES:** White, Munro, Krainiak, Meiggs

**ABSENT:** Riggs

## B. 2020 Board of Equalization and Review

Pursuant to North Carolina General Statute 105-322(c), the hearing dates for the 2020 Board of Equalization and Review need to be set in order to advertise the appropriate time.

## Motion to convene the 2020 Board of Equalization and Review on May 4, 2020 and adjourn on June 1, 2020.

RESULT: PASSED [4-0]
MOVER: Randy Krainiak

AYES: White, Munro, Krainiak, Meiggs

**ABSENT:** Riggs

### C. Advertisement of Liens on Real Property

Pursuant to North Carolina General Statute 105-369(a) the Tax Administrator must report to the County Commissioners the total amount of unpaid taxes for the current fiscal year that are liens on real property.

Motion to accept the attached report from the Tax Administrator that, as of March 30, 2020 the total amount of unpaid taxes for the current fiscal year that are liens on Real Property is \$301,430.13 and that this figure shall change over time with collections and releases.

RESULT: PASSED [4-0]
MOVER: Garry Meiggs

**AYES:** White, Riggs, Munro, Krainiak

**ABSENT:** Riggs

Pursuant to North Carolina General Statute 105-369(c), the County Commissioners need to set the date for advertising the tax lien for real property.

#### Motion to set the 2019 tax liens on Real Property advertising date of April 30, 2020.

RESULT: PASSED [4-0]
MOVER: Garry Meiggs

**AYES:** White, Riggs, Munro, Krainiak

**ABSENT:** Riggs

03/30/2020 15:		-								TC330U	COVERPAC
************** * * * *	*	* * * I * * I * * I	****	* E E E E * * *	N N N N	A A A A	* D D D D D D * * * *	*****	* * * * * *	* * * * * * * * * * * * * * * * * * *	******
Report Selectio	on:										
	Update L	ien Fe	ee ii	: De	linqu	ient					
Update Par IF Delinqu Calculate Run Option 1. Edit 2. Edit	rcels for lent Amou Interest List On List an	iv				in	1	2019			

ACS Tax System		Update Lien I	CF Pee	MDEN COUNTY TC330U	PAGE
arcel#	Taxbill#	Update Lien I  Owner  A & S PROPESTIES, LLC ACRROLL ABBOTT & DORIS ABBOTT ABODE OF CAMDEN, INC. KARL I ADCOCK ARROLL ABBOTT & DORIS ABBOTT ABODE OF CAMDEN, INC. KARL I ADCOCK ARROLL ARBORD  GARY M CHARL  BALL CAMDENSON  EVA ANDERSON  EVA ANDERSON  EVA ANDERSON  EVA ANDERSON  EVA ANDERSON  EVA ANDERSON  HANGALL CANDDEWS  HANGALL CANDDEWS  HANGALL ABOUTHONLEY, INC. ARNOLD AND THORNLEY, INC. LESLIE ASFARL  HANGALL ABOUTHONLEY, INC. LESLIE ASFARL  HANGALL ABRER  JACKIE F BALBER  TANYA W BARCOLLET  DONALD N. BARCO  LEAH B	Legal-Desc	Principal Tax	ς
2 9034 01 19 9434 0000	118535	A & S PROPERTIES, LLC	ALSO HOUSE AT 140	1,173.29	5
3-8965-00-13-0149.0000	120926	CARROLL ABBOTT & DORIS ABBOTT		187.23	3
3-8971-00-23-2253.0000	120941	ABODE OF CAMDEN, INC.		1,857.2	7
3-8972-00-63-2818.0000	120945	ABODE OF CAMDEN, INC.	MINORCA	559.4	7
3-8990-00-17-3935.0000	120955	CARL L ADCOCK	MINORCA	202.2	5
3-8973-00-09-8794.0000	118557	PORERT ALBURY	JONES LOT	838.79	5
1-7998-01-17-7758 0000	116243	SALLIE S. AMES LE	PROP. TO LOIS THORNTON & CE	CIL 432.30	0
3-9809-00-24-5173 0000	120998	DALE ANDERSON	SAN MARCO	156.1	8
2-8934-04-71-8470.0000	118582	EVA ANDERSON		299.9	4
2-8934-04-71-9395.0000	118583	EVA ANDERSON		2 490 7	3
1-7998-00-10-6800.0000	116248	MICHAEL C. ANDREWS	TITLINGE CADDES	963 7	5
2-8934-01-18-8072.0000	118589	ARNOLD AND THURNDEY, INC.	TEAGRHOLD	228.1	ĭ
2-8934-01-18-8072.1000	121006	LEGITE AGEART	CAMDEN POINT SHORES	1,659.8	5
1_7000_00_62_3898_0000	116269	MICHAEL ASKEW		1,023.2	7
1-7997-00-75-4295.0000	116330	JACKIE E BAILEY	MARANATHA ISLAND	2,537.1	5
1-7979-00-94-6193.0000	116358	HERSEY LYN BARBER		973.0	6
3-8953-00-89-0192.0000	121044	TANYA W BARCLIFT	4 TOW	3,383.5	T
3-8962-00-42-8487.0000	121045	DONALD N. BARCO	T TOL	r 295.0	e e
3-8962-00-45-9595.0000	121046	JATOYA BARCO	MITTERN TOT 1	224.3	Š
1-7999-00-32-3510.0000	121055	CECTT DARMADD HETPS	BARCO 2	156.4	7
13-8962-00-04-9097.0000	121055	CECIL BARNARD HEIRS	BARCO	170.0	8
2-8926-00-77-4923.0000	118628	DAVID L. BARNES		910.2	6
2-8944-00-14-1898.0000	118631	RUBY B. BARNES (PARKER)		275.9	4
3-8963-00-39-2431.0000	121073	IRIS J. BARTLETT	** 00 TOW 16	1,074.4	2
1-7998-01-16-3991.0000	116378	ERNEST A. BASS 111	ALSO LOT 16	/ 3 3	6
12-8926-00-04-4200.0000	110653	NANCY AND CHARLE BAIM LE	NANCY & CHARLIE BAUM RESERV	ED 382.4	4
12-8944-00-49-1932.0000	121086	ROBERT BAUTISTA	ALSO LOTS 77-80	443.4	9
12-8935-04-63-0820 0000	118671	BELCROSS PROPERTIES, LLC	MINI-STORAGE	2,090.9	10
3-8965-00-41-9838.0000	121090	BELINDA UTE MCCAULEY, TRUSTEE		1,047.2	4
3-0000-00-00-9999.9999	121092	E.C. BELL HEIRS	name and a nonmant of tom on	1 405 3	10
12-8935-02-77-9328.0000	118684	BELLE OF CAMDEN INC	REMAINING PORTION OF LOT 22	171 8	4
02-8923-00-19-3774.0013	123249	BERMIN HOLDINGS LLC	DELTCAN MARTNA	171.8	34
12-8923-00-19-3774.0051	110275	TAMET I. RIELECKT	I IIII CAN TARCATA	739.3	35
12-8945-00-42-4213.0000	120938	CHARLES BLACK	RIVERA PARK	110.0	)6
3-8965-00-44-3855.0000	121124	OTTIS K. BLACK JR.	FORBES HOME PLACE	203.5	4
1-7072-00-27-7531.0000	116414	WILLIAM E BLAND JR	COUNTRY HERITAGE	1,682.3	3.3
2-8945-00-66-3442.0000	118732	DESEAN L BOGUES SR		225.6	20
12-8945-00-76-8351.0000	118734	GEORGE H. & KAY BUGUES		126 1	12
2-8945-00-74-4558.0000	118736	TAMPO DOCTOR OF		160.3	32
12-8945-00-98-2525.0000 12-8955-00-04-7556 0000	118738	JAMES BOGUES SR.		18.4	17
12-8945-00-75-6450-0000	118743	MARILYN BOGUES		126.3	13
02-8945-00-88-9097.0000	118744	MARILYN BOGUES		135.8	35
02-8955-00-04-5387.0000	118745	MARILYN BOGUES		18.4	14
02-8945-00-98-9907.0000	118746	RONALD B. BOGUES, JR.		164	79
02-8945-00-44-9475.0000	118748	KUNALD MCCOY BUGUES UK	ROGITES	398.3	15
02-8945-00-56-7067.0000	118749	TOTAL DONNE C ARTENIE BONNE	JOHN BONDS 1/2 INTEREST	274.4	47

ACS Tax System		Update Lien Fe	Ci ee	AMDEN COUNTY TC330U	PAGE	
arcel#	Taxbill#	OWNOT  R. VERNON BRAY, UR.  R. VERNON BRAY, UR.  DEBORAH L BRENNEMAN DAVID E. BRICKHOUSE JOE ABNER MARK M. BRITE  LENTAL M. BRITE LENTAL M. BRITE LENTAL M. BRITE LENTAL M. BRITE LENTAL BROOKS HIRLEY STATEN BROOKS HIRLEY DIDLEY BROWN HILLIAM BRUNSEY, UY DALLAS BUNCH BEN F. BUTTS BEN F. BUTTS BEN F. BUTTS CHESTER BUTTS CHESTER BUTTS CHESTER BUTTS CHESTER BUTTS CHESTER BUTTS SCAR E BUTTS WILLIAM DAVID BYRUM C N. C. ASSOCIATED JOHN BUTTS JI. OSCAR BUTTS JR. OSCAR E BUTTS WILLIAM DAVID BYRUM C N. C. ASSOCIATED JOHN BUTTS WILLIAM DAVID BYRUM C N. C. ASSOCIATED JOHN BUTTS WILLIAM DAVID BYRUM C N. C. ASSOCIATED JOHN BUTTS WILLIAM DAVID BYRUM C N. C. ASSOCIATED JOHN BUTTS WILLIAM DAVID BYRUM C N. C. ASSOCIATED JOHN BUTTS WILLIAM DAVID BYRUM C N. C. ASSOCIATED JOHN BUTTS WILLIAM DAVID BYRUM C N. C. ASSOCIATED JOHN BUTTS WILLIAM DAVID BYRUM C N. C. ASSOCIATED JOHN BUTTS WILLIAM DAVID BYRUM C N. C. ASSOCIATED JOHN BUTTS WILLIAM BAVID BYRUM C N. C. ASSOCIATED JOHN BUTTS WILLIAM BAVID BYRUM C N. C. ASSOCIATED JOHN BUTTS WILLIAM BAVID BYRUM C N. C. ASSOCIATED JOHN BUTTS WILLIAM BAVID BYRUM C N. C. ASSOCIATED JOHN BUTTS WILLIAM BAVID BYRUM C N. C. ASSOCIATED JOHN BUTTS WILLIAM BAVID BYRUM C N. C. ASSOCIATED JOHN BUTTS WILLIAM BAVID BYRUM C N. C. ASSOCIATED JOHN BUTTS WILLIAM BAVID BYRUM C N. C. ASSOCIATED JOHN BUTTS WILLIAM BAVID BYRUM C N. C. ASSOCIATED JOHN BUTTS WILLIAM BAVID BYRUM C N. C. ASSOCIATED JOHN BUTTS WILLIAM BAVID BYRUM C N. C. ASSOCIATED JOHN BUTTS WILLIAM BAVID BYRUM C N. C. ASSOCIATED JOHN BUTTS WILLIAM BAVID BYRUM C N. C. ASSOCIATED JOHN BUTTS WILLIAM BAVID BYRUM C N. C. ASSOCIATED JOHN BUTTS WILLIAM BAVID BYRUM C N. C. ASSOCIATED JOHN BUTTS WILLIAM BAVID BYRUM C N. C. ASSOCIATES WILLIAM BAVID BYRUM C N. C. ASSOCIATES WILLIAM BAVID BYRUM C N. C. ASSOCIATES WILLI	Legal-Desc	Principal Tax		
3-8963-00-49-2974.0000	121178	R.VERNON BRAY, JR.	MORRISETT	611.63		
2-8936-00-16-5657.0000	118798	DEBORAH L BRENNEMAN	TERRY LEE BRENNEMAN DIED	224 . 84		
2-8934-03-30-5529.0000	118801	DAVID E. BRICKHOUSE		1,139,12		
1-7998-00-61-7934.0000	121182	TAMES I. BRIGMAN	WRIGHT	795.12		
2-8944-00-83-2343.0000	118816	MARK M. BRIGMAN SR & LISA L.	PORTION OF LOT 5	4,473.72		
1-7989-04-60-1568.0000	116466	EMMA BRITE HEIRS	***********	82.05		
1-7988-00-13-0528.0000	116468	LENIAL M. BRITE	WILLIAMS	70.70		
2-8935-02-66-5524.0000	118829	WALLY E BROOKS		1,073.16	;	
12-8955-00-08-6470.0000	110030	SHIPLEY STATEN BROOKS	BUTTS	173.88	ı	
12-8927-00-51-6069.0000	118832	SHIRLEY STATEN BROOKS		64.24		
3-8899-00-16-6880.0000	121190	ELAINE BROSCH	1/2 UNDIVIDED INTERES	35.84	i .	
1-7988-00-91-0179.0001	116479	THOMAS L. BROTHERS HEIRS	0000 SARAH MURRAY	209.52	;	
2-8936-00-48-6353.0000	118847	MARGARET OVERTON BROWN	C T SAWYER WOODLAND	555.68	3	
01-7998-00-50-3860.0000	121201	WILLIAM BRIMSRY TV	C. 2. Dimini	212.39	}	
11_7998_01-06-7206 0000	116498	DALLAS BUNCH		902.50	)	
3-8973-00-21-4314.0000	121216	BEN F. BURGESS		446.23	<u>.</u>	
3-8962-00-09-6661.0000	121217	BEN FORBES BURGESS		225.4t	1	
3-8953-04-50-6925.0000	121219	CHRISTINA HILBERT BURGESS	MOMBA SHICKI'S	29.14	î	
3-8899-00-36-1568.0000	121237	DETER BUISAVAGE	HONEL DOCKED	599.29	9	
12-8934-03-43-0085.0000	118872	CHESTER BUTTS	BUTTS	173.8	7	
72-8927-00-31-0013.0000	118873	CHESTER BUTTS	BUTTS	,58.98	3	
2-8936-00-14-3680.0000	118874	DONALD BUTTS		146.9	1	
02-8927-00-83-4439.0000	118882	JOHN BUTTS III		409.3	Š	
02-8934-03-43-3133.0000	118883	JOHNNIE BUITS IV		73.2	2	
02-8927-00-94-1355.0000	118891	OSCAR E BUTTS		309.0	0	
02-8927-00-61-0231 0000	118892	OSCAR E. BUTTS	BUTTS	173.8	5	
02-8937-00-04-3129.0000	118893	OSCAR E. BUTTS		82.1	2	
03-9809-00-23-8838.0000	121243	WILLIAM DAVID BYRUM		2/1 1	1	
03-9809-00-23-9836.0000	121244	WILLIAM DAVID BYRUM	CAMDEM DOTHE SHOPES	181.4	5	
03-8990-00-25-6293.0000	121245	TAMES A CATN	L.N. SAWYER HSE ALSO ON 104	16 & 1,458.9	ō	
02-0925-02-89-7815 0000	118906	CAMDEN CROSSING PROPERTY OWNER		115.3	1	
01-7081-00-91-3767.0000	116573	CRAIG S. CAREY	SAWYER/SHARON CHURCH ROAD	1,400.8	9	
03-8899-00-45-7551.0000	121642	CAROL WEBB DARDEN REVOCABLE TR	FISHERMAN'S VILLAGE	3.3.3 122 e	1	
03-8953-03-03-9568.0000	121275	MARY C. CARROLL, ETAL	GDPNOT TDACT	183.3	4	
02-8935-01-19-4055.0000	118920	WILLIAM CARTWRIGHT SK.	BIBNOS IRACI	329.9	2	
UZ-89Z6-UU-45-4695.UUUU Na_00E3_NA_81_9832 NAAA	121290	MATDIA S. CECIL HEIRS	SWINDELL	799.6	0	
02-8936-00-23-4750.0000	118959	AARON DARNELL CHAMBLEE ET AL	HEIRS: AARON DARNELL, JOYCE	, 166.3	2	
02-8936-00-25-5616.0000	118960	AARON DARNELL CHAMBLEE ET AL	HEIRS: AARON DARNELL, JOYC	E, 152.6	7	
02-8936-00-25-7407.0000	118961	AARON DARNELL CHAMBLEE ET AL	ALSO 15-19; HEIKS: AARON DAR	372.6	Ô	
03-8971-00-66-4706.0000	121303	NELLIE CHAPMAN CLENNA CHADDELL		451.8	ŏ	
03-8971-00-86-7714.0000	121304	CHESADEAKE REALTY ASSOCIATES		419.3	9	
03-6532-02-07-9233.0000	121308	CHESAPEAKE REALTY ASSOCIATES	RESIDUAL	797.6	4	
01-8907-00-34-3749.0000	116614	ROBERT J. CHESSON	1 LOT	588.8	3	
03-8972-00-53-4429.0000	121832	CHRIST SANCTIFIED HOLY CHURCH		412.4	3	
03-8980-00-84-6726.0000	121327	OTIS COCKRILL	:	0.1	-	

ACS Tax System		Update Lien F Owner  BARBARA JEAN COLLINAN WILLLIAM K. COLONNA MILLLIAM K. COLONNA MIL	ee C2	AMDEN COUNTY TC330U	PAGE	
arcel#	Taxbill#	Owner	Legal-Desc	Principal Tax	c	
2-9955-00-14-5422 0000	118984	BARBARA JEAN COLEMAN	FORBES	158.92	2	
1-7081-00-52-3484.0000	116634	WILLIAM K. COLONNA		558.23	3	
1-7081-00-52-7312,0000	116635	WILLIAM K. COLONNA		400.00	2	
2-8936-00-25-8274.0000	119003	MICHAEL COOPER		107 4	È	
2-8926-00-20-1902.0000	119005	RYAN & COOPER		24.3	š	
1-7998-01-06-5221.0000	116654	GARROWELL COMPLIATOR.		440.0	0	
2-8944-00-89-9502.0000	119010	DATE C COMBILE OK.		75.0	0	
2-8945-00-80-9804.0000	119010	MICHAEL DERRICK COWELL		687.1	В	
2-0944-00-99-0309.0000	119025	WINFORD COWELL JR.		142.4	3	
2-8944-00-99-0425 0000	119026	YVONNEDA N. COWELL (JENKINS)		225.8	3	
2-8943-01-47-1120.0000	119035	EMILY FORBES CRAIN	TREASURE POINT	438.3	9	
3-9809-00-33-4725.0000	121363	DENNIS CREASY	THE POINT	52.5	9	
1-7997-00-29-9328.0000	116671	GARY A. CREASY JR.	SOUTH MILLS SHORES	85U.8 17 1	5	
1-7989-03-12-7111.0000	116674	CHARLIE & TEENIE CREECY		176.5	7	
1-7998-01-08-9951.0000	116675	KIM CREECY	OTTERMINA	468.8	Ś	
1-7998-01-09-9025.0000	116676	KIM CREECY	THE DOTNT CAMDEN POINT SHO	RES 62.6	2	
3-9809-00-66-0120.0000	121374	ADAM CHOCCI IN	IIII LOZALI, GIRDDI LOZALI DIIO	99.0	2	
3-8899-00-46-4402.0000	1110139	TARTTHA RENEE CARTER CRUISE		680.7	9	
1 0016 00 00-6669 0000	116691	BRANDON CURLES		1,084.5	6	
2-0953-03-03-0033.0000	121388	ROBERT DAIL	TAYLOR'S BEACH	100.6	5	
3-8953-03-02-4652.0000	121389	ROBERT DAIL	TAYLOR'S BEACH	183.3	9	
3-8953-03-12-1762.0000	121390	ROBERT DAIL	TAYLOR'S BEACH	244.8	8	
12-8935-03-40-3531.0000	119069	EVERETT ASHLEY DAVENPORT JR		106.0	2	
2-8935-03-40-3652.0000	119070	EVERETT ASHLEY DAVENPORT JK	WHITPEUNTI CUODES	15.8	7	
2-8943-01-06-0854.0000	119072	JEWEL H. DAVENPORT	WILTERALL SHORES	15.8	6	
02-8943-01-06-1804.0000	119073	TEWEL H. DAVENPORT	WHITEHALL SHORES	15.8	6	
12-8943-01-06-1855.0000	119075	TEWEL H DAVENDORT	WHITEHALL SHORES	15.8	7	
12-8943-01-06-2805.0000	119076	TEWEL H DAVENPORT	WHITEHALL SHORES	15.8	6	
72-8943-01-06-2805.0000	119077	TEWEL H. DAVENPORT	WHITEHALL SHORES	15.8	7	
12-8943-01-06-3855.0000	119078	JEWEL H. DAVENPORT	WHITEHALL SHORES	15.8	6	
2-8943-01-06-4805.0000	119079	JEWEL H. DAVENPORT	WHITEHALL SHORES	15.8	17	
2-8943-01-06-4855.0000	119080	JEWEL H. DAVENPORT	WHITEHALL SHORES	1 006 3	10	
)2-8943-01-06-9013.0000	119081	JEWEL H. DAVENPORT	WILLERALL CHOPEC	644 3	0	
2-8943-01-06-9085.0000	119082	JEWEL H. DAVENPORT	WHITEHALLI SHOKES	666.1	4	
12-8943-01-08-8432.0000	119083	MARCARRY DECKER HETES		9.0	1	
12-8924-00-61-4600.0000	119116	DIAMOND SOLID INVESTMENTS LLC		126.5	4	
12-0537-00-50-0274.0000	116744	DISMAL CANAL INCORPORATED	PRITCHARD	216.4	15	
3-8980-00-60-3198.0000	121427	ROMEO DISMAYA	VICTORY GARDENS	14.9	33	
3-8971-00-65-8424.0000	121429	JOYCE DIXON		274.3	39	
02-8945-00-67-3935.0000	119119	RONALD P. DODSON		819.4	T.	
02-8945-00-67-6899.0000	119120	RONALD P. DODSON	ивопрот мерсер	426.	59	
02-8945-00-53-2350.0000	119128	CARTER C DUZIER	HERDERI PERGER	350.5	57	
03-8964-00-72-2957.0000	121441	DAMGEV B DITTLEY		216.0	33	
03-8954-00-00-8730.0000	116759	DORIS EASON		87.1	33	
01-8907-00-34-2520 0000	116762	JONATHAN & SHERRY EASON		217.1	1.0	
01-8907-00-34-3335.0000	116763	JONATHAN & SHERRY EASON		505.4	19	
03-8973-00-22-6088.0000	121461	RICKY LEE EDWARDS		459.	58	
03-8973-00-22-6159.0000	121462	RICKY LEE EDWARDS		963.	5 /	

ACS Tax System		Update Lien	Fee	MDEN COUNTY TC330U	PAGE
arcel#	Taxbill#	OWNEY  LICKY LIE EDWARDS  SICTLA RIGGS EDWARDS SHEILA RIGGS EDWARDS BENJAMIN C EPPERLY BENNYM C EPPERLY BENNYM C EPPERLY LAS LETTER LIGHT ET LETTER FLOYD & JUNE T. ETHERIDGE LASELLE ETHERIDGE ETAL LE LAGRA STREEL ETHERIDGE FALL LAGRA STREEL ETHERIDGE FALL ANNIE EVANS HELDS EDWARDS S. EVANS EDWARDS G. EVANS EDWARDS S. EVANS EDWARDS S. EVANS EDWARDS S. EVANS EDWARDS G. EVANS EDWARDS S. EVANS EDWARD	Legal-Desc	Principal Tax	
3-8973-00-22-6302 0000	121463	RICKY LEE EDWARDS		12.54	
3-8953-04-70-4645.0000	121468	SHEILA RIGGS EDWARDS		561.35	
3-8973-00-30-0618.0000	121476	SHEILA RIGGS EDWARDS	FOSTER	000.40	,
1-7989-04-51-8515.0000	116775	BENNY MICHAEL ELKINS	TROTTERS ESTATES	766.45	
1-8000-00-36-6147.0000	110106	B F ETHEDIDGE HEIRS	11101111110 111111111	808.33	3
2-8935-02-66-7093.0000	119187	B F ETHERIDGE HEIRS		203.46	5
2-8944-00-51-7111.0000	119188	FLOYD & JUNE T. ETHERIDGE	DANSON'S GRANT	2,475.06	
3-8953-03-02-1576.0000	121493	FLOYD & JUNE T. ETHERIDGE	TAYLOR'S BEACH	590.54	
2-8945-00-41-2060.0000	119189	LASELLE ETHERIDGE SR. HEIRS	ALSO 166 BUSHELL RD	709.43	7
1-7989-04-50-7223.0000	116796	LAURA ETHERIDGE ETAL LE	TE TO LAURA ETHERIDGE, ERNES!	592.68	3
2-8954-00-97-5406.0000	119191	MYKA SHAW ETHEKIDGE BIAD	IMMANIS IN COMMON	745.65	5
3-8954-00-97-9503.0000	121490	POWADO S EVANS ETHY		804.78	3
1-7997-00-22-1546.0000	116798	EDWARDS S. EVANS		833.15	2
2-8946-00-81-1428.0000	119204	EDWARDS S. EVANS		64.00	)
2-8955-00-26-0612.0000	119209	GLORIA B EVERETT		284.69	±
1-7090-00-88-9284.0000	117507	MATTHEW P EVERS		451 68	3
1-7989-04-91-4923.0000	116812	ANDREW PEREBEE		488.3	9
1-7989-04-90-6715.0000	110220	ANDREW PEREDER REIRO		1,143.66	5
2-8954-00-43-8538.0000	119223	H C FEREBRE TV		9.4	7
2-0926-00-35-0330.0001	119247	KAREN BERRY FEREBEE		1,152.83	2
2-8944-00-36-1417.0000	119257	ROSA ALICE FEREBEE HEIRS	SEYMOUR	1,889.6	4
2-8937-00-41-9024.0000	119258	TONIA BANKS FEREBEE		316 31	ń
3-8971-00-23-8266.0000	121517	STEPHEN W. FINLEY		711.0	5
3-8965-00-43-1830.0000	121527	DODA PURMS POPRES		228.2	6
3-8965-00-37-4242.0000	121534	DORA EVANS FORBES	HOUSE & LOT	118.9	1
12-8935-03-30-3126.0000	119278	GLENN ALLAN FORBES ET AL		550.1	0
3-8954-00-97-9233.0000	121546	ISAAC CROSBY FORBES		315.5	4
3-8973-00-18-4582.0000	121549	JEREMY WILLIAM FORBES	TTO DOMESTIC DO CHEDITEN	767 9	5
3-8973-00-23-5745.0000	121569	STEPHEN CLAYTON FORBES LE	DIFE SSIAIE INEN IO SIEPAEN	HEN 184 7	4
3-8973-00-23-5810.0000	121570	WILLARD O FORRES	DIMINIMA CIMILITON TOTALD IN A	356.8	4
3-8990-00-54-8379 0000	121601	CHRISTOPHER FROST-JOHNSON	BROAD CREEK CLUB	148.0	9
3-8953-03-44-0320.0000	121606	FREDERICK MILTON GALLOP		330.6	8
1-7999-00-78-4680.0000	116869	BERTHA MARLENE GARRETT	WATERFRONT	1 061 3	9
1-8000-00-38-1853.0000	117914	KENNETH R GILL	CHRISTOPHER'S ACRES	1.854.0	2
2-8944-00-50-9888.0000	119356	CORY GODFREY	THENER CHT	257.7	4
11-7997-00-66-7449.0000	121675	MARY E GRAY	ALSO LOT 15	. 11.4	6
11-8907-00-04-7741.0000	116930	MELISSA N GRAY LE	L DANIEL GRAY & NORA MANSFI	ELD 614.2	6
3-8965-00-35-9276.0000	121686	DOUGLAS M. GREGORY TRUST		109.1	.2
3-8965-00-36-8180.0000	121687	DOUGLAS M. GREGORY TRUST	THE THE THE CORD NO DENTAGE OF	68.9	7
02-8946-00-28-6529.0000	119399	EARLINE T GREGORY LE	AFTER LE GUES TO DENISE G	671 A	4
02-8935-01-08-8786.0000	119403	LINWOOD GREGORY		1,199.4	ŝ
01-7090-00-70-3221.0000	1216934	NORMOOD HENRY GREGORY I'E	REMAINDER INTEREST TO DEBRA	. G 791.4	6
03-8953-04-90-2618.0000	121692	WILLIE M. GREGORY		902.0	13
01-7989-04-60-0628 0000	116940	JAMES GLEN GRIFFIN		72.5	0
01-7989-04-60-1711.0000	116941	JAMES GLEN GRIFFIN	LOY	452.7	1
01-7090-00-60-5052.0000	116943	JOE GRIFFIN HEIRS	WHITE	93.0	19

ACS Tax System 03/30/2020 15:42:15		Update Lien F  Owner  OWN E GRIPPIN HEIRS SHIELEW GRIPFIN ETAL SHIELEW GRIPFIN ETAL SHIELEY GRIPFIN ETAL SHIELEY GRIPFIN ETAL SHIELEY GRIPFIN ETAL WILLIAM EDWARD GRIFFIN WILLIAM EDWARD GRIFFIN GRIPPIN ETAL WILLIAM EDWARD GRIFFIN GENEST IN & CLARISA GERGIO ALBERTO GUTIERREZ ROBERT M. HAMMOND UNNCENT TOD HAMMOND UNNCENT TOD HAMMOND ENNYS HAMPTON JR KENNTH A. & CHANKIS GOBERT M. HAMMOND ENNYS HAMPTON JR KENNTH A. & GUNNTT M. HARRELL BENNARD O. HARRIS DOSHUA KADE HARRIS OSHUA KADE HARRIS MARY GODWIN HARRIS OSHUA KADE HARRIS OSHUA KADE HARRIS OSHUA KADE HARRIS OC. RUSSELL HASTINGS JR C. HUSHELL HASTINGS HONLIAM HENTT CLOAH J. HIGGINEOTHAM MARK DAN HEWITT CLOAH J. HIGGINEOTHAM MARK HER HEBERT LINDA SUE LAMB HINTON CAROLYN V. HOLLAND WARREN HOOVER HOWARD K. HOUTZ JR. TABATHA LYNN HUACUZ CLEVELAND & RUSY HUGHES CLEVELAND & RUSY HUGHE	Ci ae	AMDEN COUNTY TC330U	PAGE	
Parcel#	Taxbill#	Owner	Legal-Desc	Principal Tax	;	
11-7999-00-69-6558 0000	116944	JOHN E GRIFFIN HEIRS		370.90		
2-8936-00-24-7933.0000	119418	SHIRLEY GRIFFIN ETAL	ETAL=M.JAMES, E.EDWARDS,	41.17		
2-8936-00-24-8909.0000	119419	SHIRLEY GRIFFIN ETAL	ETAL=M.JAMES,E.EDWARDS,	102.41		
2-8936-00-25-5063.0000	119420	SHIRLEY CRIFFIN ETAL	ETAL=M.JAMES, E.EDWARDS,	73.34		
01-7090-00-98-1714.0000	116954	WILLIAM EDWARD GRIFFIN		249.33		
1-7998-00-53-8764.0000	116959	ERNESTO III & CLARISSA GUERRA		242.87		
3-8965-00-36-4856.0000	121712	JEFFREY NEAL GURGANUS		365.30	,	
2-8936-00-59-9955.0000	119427	SERGIO ALBERTO GUTTERREZ		104.23	,	
1-7997-00-29-3933.0000	116977	ROBERT M. HAMMOND		207.07		
3-8972-00-67-2843.0000	121726	VINCENT TOD HAMMOND	CURTOMORUPDO ACRES	511 5		
11-8000-00-29-4327.0000	116496	PENNI B HAMPION OR PARTIES A C TANDO M DADDOLL	DELIMOOD	589 88		
2-8946-00-60-5554.0000	1117100	DWAVNE UNDER	BIDGESS	997.30	i	
3-8971-00-54-7373.0000	121/38	DWAINE MARKID	DOKGESS	49 04	í	
2-8936-00-25-9511-0000	110404	POWARD O. MARKIS		464.04		
2-8936-00-25-9587.0000	121720	TOCHIN VADE WARRIS		202.74	i	
3-89/1-00~53~/463.0000	119492	MARY CODWIN HARRIS		19.84	1	
3-0962-00-56-7217 0000	121744	TONYA HUGHES HARRIS		619.23	Ĺ	
3-8973-00-17-0492 0000	121749	JAMES MIDDLETON HARRISON JR		284.98	3	
3-8973-00-27-0452.0000	121751	LOLA BECKHAM HARRISON		351.49	9	
2-8934-01-29-4776 5853	119518	C. RUSSELL HASTINGS JR.	108 WEST 158 US	2,234.13	L	
2-8935-02-88-7841.0000	119519	C. RUSSELL HASTINGS		1,707.7	Ĺ	
2-8943-01-37-7299.0000	119528	BONITA HEATH		18.78	3	
3-8971-00-75-2067.0000	121772	PATRICIA PIERCE HEATH	GOOSE CREEK	336.43	2	
1-8907-00-07-6564.0000	117031	DALLAS HEWITT LE	DB162-292 REMAINDER INT TO	587.60	2	
01-7090-00-95-4019.0001	117038	MARK DAN HEWITT	1/2 UND INT	130.9	5	
03-8965-00-44-3670.0000	121782	CLOAH J. HIGGINBOTHAM		454.7.	<u>l</u>	
03-8965-00-44-4401.0000	121783	CLOAH J. HIGGINBUTHAM	CDANDY CAMMED	12 0	9	
31-7090-00-52-5324.0000	117048	MARY RHODES HILBERT LE	GRANDI SAWIER	255 1.	4	
01-7998-01-17-9903.0000	117052	BONNI SAWIER HINSON		192 8	Ē	
02-8934-01-17-5367.0000	119558	LINDA SUE LAMB HINTON	HOME C MODILE HOME DADA	4 777 2	0	
02-8934-01-18-6001.0000	113223	CAROLYN B HOLLAND BE AL	HOME & MOBILE HOME FAKK	418 0	1	
33-8972-00-56-6443.0000	121/93	CAROLIN D ROLLAND ET VII		49.6	ä	
12-8936-00-13-6524.0000	119572	CAROLIN V. HOLLAND		114.5	5	
12-8950-00-13-0023.0000	121797	WARREN HOOVER		16.3	5	
12-8923-00-09-5774 0006	123266	HOWARD K. HOUTZ JR.	HARBOR PLACE UNIT	1,112.7	5	
12-8943-01-36-0958.0000	119585	TABATHA LYNN HUACUZ		929.9	1	
3-8961-00-69-1918.0000	121812	CLEVELAND & RUBY HUGHES		196.5	1	
3-8962-00-56-7699.0000	121813	CLEVELAND & RUBY HUGHES		179.0	5	
3-8962-00-56-9704.0000	121814	CLEVELAND & RUBY HUGHES		178.2	1	
3-8962-00-70-7416.0000	121815	CLEVELAND & RUBY HUGHES		74.9	5	
02-8935-02-75-1959.1000	119595	DORIS HUGHES	LEASEHOLD	605.1	9	
03-8899-00-36-1699.0000	121827	RICHARD HUNEYCUTT	HONEYSUCKLE	25.1	5	
03-8899-00-07-3170.0000	121836	MARY HUYNH	EDGEWAIER	135.4	4	
01-7989-04-51-6248.0000	117121	TAMMI JU INGE DOGERNA MEDGED INGEAM	TITOTOU MODOOD DOTATE DILE O	135.4	ā.	
02-8935-01-07-0916.0000	119603	KUSETIA MEKCEK INGKAM	OUDITH MEKCEK PRIMIE BIHE :	1 230 8	5	
03-8965-00-12-6269.0000	121849	CENTE W TEEV	FATDHAVEN	1,430.0	š	
03-9809-00-24-8236.0000	117121	TARRAN TERRET	T SALAMAY VIDIN	1,050.0	Ř.	
01-7060-01-38-1944.0000	117122	TORRER BAKER TACKSON JP	T.EASEHOLD	788 3	ĭ	
02-0072-00-46-7060 0000	121067	LVNN W & RENJAMIN R JAMES TIT	man an mad Valle	1.428.9	2	
03-03/2-00-40-/358.0000	121007	TAXES I GLODE DELOG SUITES LIL		252.5	ĭ	

ACS Tax System 03/30/2020 15:42:15		. Update Lien	Fee Legal-Desc Legal-Desc Leasehold Danson's Grant Danson's Grant SNAPDRAGON RIGGS KIGHT KIGHT KIGHT KIGHT SAN MARCO SEA BREEZE  STORE & MARINA WILL RECORDED NOVEMBER 16,1: BLOCK 1 L-11 CAMDEN POINT SHORES BLOODFIELD WILLEY TAR CORNER VILLAGE TAR CORNER VILLAGE	NDEN COUNTY	PAGE	
Parcel#	Taxbill#	Owner .	Legal-Desc	Principal Ta	x	
2-8936-00-25-7407.0001	119630	CLARA JENNINGS HEIRS		72.0	0	
12-8934-04-72-0416,0000	119645	PAULINE JETTE		797.0	0	
2-8934-01-18-8282.0000	119652	BRIDGET CARTWRIGHT JOHNSON		2,821.1	5	
1-8907-00-90-8837.0000	117163	HAROLD JOHNSON		19.0	9	
1-7080-00-74-2417.0000	117164	IRVIN E JOHNSON III		330.0	2	
3-8965-00-12-0953.0000	121896	BRUCE JONES HEIRS		1 014 7	1	
02-8916-00-39-5170.0000	119668	DONALD RAY JONES		1,014.7	2	
02-8916-00-39-4204.0000	119670	GREGORY MARK JONES	T DR GUUOY D	200.0	2	
02-8916-00-39-4204.1000	119671	GREGORY MARK JONES	DAMONIA CDANE	448 4	1	
02-8943-00-68-6720.0000	119672	GREGORY MARK JUNES	DAMONIC CRAME	466	ñ	
2-8943-00-68-7840.0000	119673	GREGORY MARK JUNES	DANSON S GRANI	1.543.3	8	
03-8953-03-31-8879.0000	122072	T D TODDAY HETE		196.5	3	
33-8943-04-93-8214.0000	121026	L. P. UORDAN DELKO	SNAPDRAGON	14.4	7	
03-8889-00-88-4188.0000	121925	DEMAND NAME	DIAL DIGIOON	462.2	25	
03-8971-00-38-9516.0000	121931	BDIAN K KICHT	RIGGS	398.5	0	
03-8973-00-19-1323.0000	121948	TEFFREY S KIGHT		200.0	7	
03-8971-00-66-6199.0000	121953	MORRIS I. KIGHT III	KIGHT	230.3	33	
03-0373-00-44-3000.0000	121954	MORRIS I. KIGHT TIT		949.3	30	
03-8973-00-35-6761 0000	121955	MORRIS LEO KIGHT SR LE		67.8	34	
03-8973-00-44-9165 0000	121956	MORRIS LEO KIGHT SR LE	KIGHT	274.6	54	
03-8973-00-44-3103.0000	121957	MORRIS LEO KIGHT SR LE	KIGHT	41.8	30	
03-8973-00-54-3902 0000	121958	MORRIS LEO KIGHT SR LE	KIGHT	60.6	57	
03-9809-00-24-6322.0000	121971	DAVID B. KIRBY	SAN MARCO	76.4	14	
03-8889-00-58-2124.0000	121973	KIMBERLY RAE KLINGBAIL	SEA BREEZE	18.2	26	
02-8934-03-20-9727.0000	119718	JARRETT D KOCH		43	35	
02-8954-00-55-1355.0000	119742	KARL W KRAUSS SR LE		4.	J /	
02-8954-00-66-5313.0000	119743	KARL W KRAUSS SR LE		2.1	0.0	
02-8954-00-66-6396.0000	119744	KARL W KRAUSS SR LE		4.	0.0	
02-8954-00-76-2365.0000	119745	KARL W KRAUSS SR LE		12.	00	
02-8954-00-63-8828.0000	119746	KARL WILLIAMS KRAUSS	GMODEL C MADINA	10 032	22	
02-8934-01-17-4778.0000	119768	LARRY G. LAMB SR	STORE & MARINA	10,032.	70	
02-8954-00-97-5888.0000	119770	RUSSELLETTE LAVERNE LAMB HELL	KS	106	50	
01-7979-00-93-2645.0000	118270	MARGARET HELEN LARABEE LANE		. 650	17	
02-8934-02-66-5075.0000	119777	PATRICIA ANN DANG		320.	61.	
02-8954-00-43-5945.0000	119786	EDWARD GEORGE LAROSE	PROPERTURE	1 355	84	
03-8889-00-97-8243.0000	122040	DALE LE	BUGEWATER	274.	42	
01-7998-00-77-0454-0000	110010	WILLIAM DOUGLAS LEADY III	•	193.	84	
02-8934-04-53-4599.0000	122274	WILDIAM DOOGHAS DEAK! III	PELICAN MARINA	171.	84	
02-8923-00-19-3774.0019	117207	TAMMY LODDATHE LETEMOT-CAIN	I II I	657.	68	
01-7998-01-06-3034.0000	110205	NATHAN D LILLY	WILL RECORDED NOVEMBER 16,15	98 309.	98	
02-03-30-01-33-7 0000	119826	CAROLYN A LILLY		128.	13	
02-0953-03-13-0652 0000	122093	ANITA HARRISON LIVINGSTON	BLOCK 1 L-11	495.	52	
03-8952-00-82-7695 0000	122094	ELLA LLOYD		300.	82	
03-8899-00-37-0046.0000	122095	ELIZABETH LONG	CAMDEN POINT SHORES	16.	16	
01-7989-04-50-9039.0000	117329	EULA LOWE	BLOODFIELD	131.	94	
02-8934-03-02-7531.0000	119852	ROBERT LUTHER		128.	14	
02-8955-00-57-7080.0001	119853	EVELYN LUTON	WILLEY	403.	91	
03-8971-00-59-2080.0000	122101	MARY ELIZABETH LYNCH		155.	35	
01-7090-00-82-5970.0000	117358	MAINSTAY CONSTRUCTION, INC	TAR CORNER VILLAGE	83.	/3	
01-7090-00-83-0122.0000	117359	MAINSTAY CONSTRUCTION, INC	TAR CORNER VILLAGE	38.	57	
01-7090-00-83-1303,0000	117360	MAINSTAY CONSTRUCTION, INC		259.	20	

ACS Tax System 03/30/2020 15:42:15		Update Lien F	ree CAI	IDEN COUNTY CC330U	PAGE
Parcel#	Taxbill#	OWNET  OW	Legal-Desc	Principal Tax	
11-7090-00-92-5561.0000	117361	MAINSTAY CONSTRUCTION, INC	TAR CORNER VILLAGE	351.31	
3-8953-03-03-5096.0000	122120	ROBERT & MARGARET MANRIQUEZ		327.72	
1-7081-00-85-8339.0000	117377	GLENNA WHITEHURST MARKHAM		1,050.13	
1-7989-04-51-2521.0000	117381	RANDALL MORRIS MARKS		140.70 633.67	
3-8965-00-42-9214.0000	122143	JANICE FERRELL MASON	DODDOW D C T.VN MAGGIPT.T.O HA	70 933 25	
2-8955-00-07-5999.0000	117401	NAMEY W MONITIEPPD PTAI.	HARRIS LOT- ETAL-NANCY JUNE	557.24	
1 0000 00 51 2064 0000	117411	CHARLES E & SHETLA E MCCOV	madelo loi bino manor/oune,	918.44	
11-7000-04-71-1712 0000	117417	CARY VAN MCCOY		899.67	
12-0965-00-44-7929 0000	122169	WHALON & KATHLEEN MCCULLEN	404 SANDY HOOK ROAD HOME ALS	426.52	
13-8965-00-55-0402 0000	122170	WHALON & KATHLEEN MCCULLEN		214.64	
2-8934-03-31-9750.0000	119911	CAROLYN MCDANIEL		489.65	
2-8934-03-32-7553.0000	119912	CAROLYN MCDANIEL		307.94	
02-8934-03-43-2243.0000	119913	CAROLYN MCDANIEL	ASKEW	432.88	
02-8936-00-21-4428.0000	119914	CAROLYN MCDANIEL		150.68	
02-8934-03-32-7553.1000	119915	RAYMOND MCDANIEL	LEASEHOLD	683.27	
01-7969-00-94-6590.0000	117454	LAWRENCE MCGROGAN		295.79	
02-8944-00-91-5401.0000	119930	LOIS F. MCLAWHORN	CONTRACTOR	1 044 60	
03-8962-00-05-0472.0000	122181	FRANK MCMILLLAN HEIRS	T PACPUOT D	210 96	
J2-8944-00-91-5401.1000	119935	BRIAN REITH MCPHERSON	HENSEHOLD	642 68	
01-7998-01-27-1657.0000	117461	THANTITE MODURDION		1 595 93	
01-7999-03-01-1479.0000	117466	CRODGE MCDUERGON HETPS	DEADCEVILLE	314 81	
01 7000 04 01 6721 0000	117407	OTHER MODIFIED ON FTAT.	HETRS-STEVE EMMUANUEL RUBY	225.20	
01-7909-04-91-6721.0000	117485	STEVEN DELBERT MCPHERSON	AFTER LE GOES TO	96.62	
02-8944-00-98-7390 0000	119986	BEATRICE MERCER		435.78	
02-8945-00-80-7505 0000	119987	BEATRICE MERCER		462.59	
02-8955-00-13-8821.0000	119988	BEATRICE MERCER		64.28	
02-8944-00-88-2672.0000	119994	JOHNNIE MERCER HEIRS	NOT OWNED BY JOHNNIE MERCER	18,31	
02-8944-00-98-6938.0000	119995	JOHNNIE MERCER HEIRS	RESIDUAL ACRES AS PER	292.82	
02-8944-00-99-1027.0000	119996	JOHNNIE MERCER HEIRS	RESIDUAL ACRES AS PER	328.14	
02-8954-00-19-5386.0000	119997	JOHNNIE MERCER HEIRS		236.14	
02-8945-00-43-7440.0000	119998	LARRY & ANNIE MERCER		207.42	
02-8945-00-91-2245.0000	119999	LARRY & ANNIE MERCER		462.63	
02-8955-00-13-7846.0000	120003	MARIE MERCER		1 400 51	
02-8944-00-62-7909.0000	120009	JON R MERRITT	MINIMUS CIDIO INTO 2	1,490.53	1
02-8934-01-28-1071.0003	120010	HOLLA IL MEMBEROOM	DANGONIG CDANT	1,112.0	
02-8944-00-90-0022.0000	117522	CUADIDO MILLED HEIDS	DANGON D GIGANI	544 9	ī
03-8963-00-01-1714.0000	122221	CHARLES I MILLER IR	SANDERLIN	658.70	)
01-7082-00-49-2340 0000	117537	JOHN MILLER	PARCEL A	120.25	5
01-7998-01-19-3937.0000	117547	DOROTHY M. MITCHELL	HOME	746.93	3
01-7999-00-22-5262.0000	117549	I.J. MITCHELL HEIRS		149.3	7
01-7999-00-12-8596.0000	117553	MOSES MITCHELL HEIRS	MCBRIDE CHURCH	215.49	9
02-8923-00-19-3774.0020	123282	JOSEPH MIXON	PELICAN MARINA	171.8	<u>t</u>
02-8937-00-50-2005.0000	120033	BRENDA MOORE		1,086.2	3
01-7989-04-51-0830.0000	117570	JUDY WESTON MOORE	MCBRIDE	503.7	5
01-7999-00-89-7461.0000	117576	TYKON G. MOORE JR. ETAL		207.7	, ,
01-7989-00-03-2301.0000	117586	ANTHONY D MORKIS	DODMOSTNO	520.8	2
03-8990-00-18-6042.0000	122252	LAKKI MUTLEI	FORTOLINO	6 051 6	1
01-7989-04-60-1101-0000	117618	CAROLIN JAMES MUNDEN	BLOODFIELD-CAROLIN DECEASED	α 251.b	*
03-8965-00-13-1025.0000	122255	SHARON EVANS MUNUEN		719 4	1

ACS Tax System 03/30/2020 15:42:15		Update Lien Fe	ee CAM	DEN COUNTY C330U	PAGE.	
Parcel#	Taxbill#	Update Lien Formation of the Compact	Legal-Desc	Principal Tax	:	
02-8955-00-26-8515.0000	120074	KIMBERLY S. MUTTA	KIMBERLY MUTTA & PEGGY BEDLOW	180.92		
2-8955-00-26-9871.0000	120075	KIMBERLY S. MUTTA	KIMBERLY MUTTA & BRANDY BEDLO	N 180.92		
03-8971-00-52-2932.0000	122266	MICHAEL NASH JK.	1079 10 6 1/2 OF 11	956 83	;	
13-8970-00-29-5452.0000	122399	ANNIE NEWRY	1015 10 & 1/2 01 11	447.42		
3-9809-00-34-0230.0000	122304	DUNG NGUYEN	FAIRHAVEN	939.71		
3~8889-00-97-9250.0000	122306	KHANH NGUYEN	EDGEWATER	363.34	ė.	
3-8889-02-97-9370.0000	122307	KHANH NGUYEN		84.81		
3-8899-00-07-0177.0000	122308	KHANH NGUYEN	EDGEWATER	1,445.61		
3-8899-00-07-1174.0000	122309	KHANH DUC NGUYEN	EDGEWATER	700 10		
3-8963-00-00-8453.0000	122310	NMI DEODERTES II.C	DET.TOWN MARTNA	. 41 30	i	
12-8923-00-19-3774.0027	123205	NMAT DEODERTIES LLC	PELICAN MARINA	149.64	Ĺ	
12-8923-00-19-3774-0020	123291	NMJ PROPERTIES LLC	PELICAN MARINA	149.64	į.	
2-8923-00-19-3774.0030	123292	NMJ PROPERTIES LLC	PELICAN MARINA	149.64	l.	
2-8923-00-19-3774.0037	123293	NMJ PROPERTIES LLC	PELICAN MARINA	171.84	l.	
2-8923-00-19-3774.0040	123294	NMJ PROPERTIES LLC	PELICAN MARINA	238.44	±	
2-8923-00-19-3774.0041	123295	NMJ PROPERTIES LLC	DELICAN MARINA	230.44	* 1	
2-8923-00-19-3774.0042	123296	NMAT DEODERATIES LIC	DELTCAN MARTNA	238.44	1	
2-0923-00-19-3774-0043	123298	NMI PROPERTIES LLC	PELICAN MARINA	238.44	Ī.	
2-8923-00-19-3774.0044	123299	NMJ PROPERTIES LLC	PELICAN MARINA	238.44	1	
2-8923-00-19-3774-0047	123300	NMJ PROPERTIES LLC	PELICAN MARINA	171.84	1	
2-8923-00-19-3774.0048	123301	NMJ PROPERTIES LLC	PELICAN MARINA	171.84	1	
2-8923-00-19-3774.0050	123302	NMJ PROPERTIES LLC	PELICAN MARINA	1/1.84	4	
2-8923-00-19-6748.0000	123303	NMJ PROPERTIES LLC		112.5	±	
12-8926-00-13-6839.0000	120109	NORTHEASTERN COMMUNITI		516 3	1	
12-8934-03-31-2/36.0000	122319	MICHAEL OBER		22.4	â.	
13-8899-00-46-3263.0000	122327	MANDELL G OSHIER	FISHERMAN'S VILLAGE	128.2	B	
3-8971-00-69-4490.0000	122348	GILBERT WAYNE OVERTON &	1/2 UNDIVIDED INTEREST	120.3	9	
3-8972-00-53-3618.0000	122350	GILBERT WAYNE OVERTON &	1/2 UNDIVIDED INTEREST	141.3	8	
3-8972-00-53-4986.0000	122351	GILBERT WAYNE OVERTON &	1/2 UNDIVIDED INTEREST	6.7	3	
13-8972-00-54-4332.0000	122352	GILBERT WAYNE OVERTON &	I/2 UNDIVIDED INTEREST	131 6	2	
13-8972-00-55-8038.0000	122353	GILBERT WAYNE OVERTON &	ROY FORBES	79.4	2	
13-8972-00-55-5458 0000	122355	GILBERT WAYNE OVERTON &	1/2 UNDIVIDED INTEREST	41.2	0	
3-8972-00-64-0538.0000	122356	GILBERT WAYNE OVERTON &	-,-	675.8	4	
3-8972-00-64-0730.0000	122357	GILBERT WAYNE OVERTON &		596.5	4	
3-8972-00-64-0822.0000	122358	GILBERT WAYNE OVERTON &		326.6	4	
3-8972-00-64-0923.0000	122359	GILBERT WAYNE OVERTON &	1 /o INTERIOR TAMEDO	326.6	4	
3-8972-00-71-0033.0000	122360	GILBERT WAINE OVERTON &	1/2 UNDIVIDED INTEREST	303.7	Ť	
13-89/2-00-76-7268.0000	122361	GILBERT WAINE OVERTON &	1/2 UNDIVIDED INTEREST	72.8	ō	
2-8935-02-65-9762 0000	120137	CLARENCE OWENS	1/2 ONDIVIDUD INTERNOOT	. 23.4	9	
3-9809-00-16-9386.0000	122370	ANTHONY JOHN PADGETT	HUSBAND DECEASED	47.5	6	
3-8964-00-85-4963.0000	122372	DEANNA PALMER		1,171.0	8	
11-7090-00-72-0215.0000	117740	JO ANNE O. PARRISH	BOGGS	2.8	4	
01-7999-00-69-6159.0000	117741	JO ANNE O. PARRISH	WILLIAMS #4	4.1	5	
11-7998-01-09-7155.0000	117747	CORNELIUS P & GLORIA E PAXTON	MADA HIRTHAN	337.6	0	
13-8972-00-35-9613.0000	122394	MICHAEL D. & HELEN M. PEKKI	PICUPPMANIC WILLACE	322.5 197 1	5	
13-0077-00-45-4750.0000	142399	FEIDA U CARPENICA FAMILII TRUST	TOTHER D ATTITUDE	227.1	š	

ACS Tax System		Undate Lien Fe	e CAI	NDEN COUNTY	PAGE	
03/30/2020 15:42:13	Taxbill#	Update Lien Fo Owner  MALCOIM A PIERCE MITCHELL FAUL FIPKIN MITCHERD JR.  BATORI POWELL CARE HERRILL M PRICE JR BERNICE FUGH JAMIE SEMES LIC GHOC HOMES LLC GHOCH HOMES LLC GHOCH HOMES LLC GHAULIO A QUEZADA CAROL RAGAN RYAN J RESE RENEWABLE GREEN INC CLARENCE M. RICHARDSON, JR. SANDRA GREE ENENEWABLE GREEN INC CLARENCE M. RICHARDSON CHESENDE RICHARDSON CHESENDE RICHARDSON CHESENDE RICHARDSON CHESENDE RICHARDSON HELLA JANE RICHARDSON CHESENDE RICHARDSON HELLA JANE RICHARDSON HELLA JANE RICHARDSON MOSES DODOERSON MOSES BODOERSON MOSES BODOERSON MOSES BODOERSON MOSES MOSES THOMAS ROSE SE THOMAS ROSE MOSE THOMAS ROSE SE THOMAS ROSE SE THOMAS ROSE SE THOMAS ROSE THOMAS ROSE SE THOMAS ROSE TO SE THOMAS ROSE SE THOMAS ROSE SE THOMAS ROSE SE THOMAS ROSE	Legal-Desc	Principal Tax	:	
				e ne		
03-8980-00-84-5727.0000	122408	MALCOLM A PLERCE	DATOTIC TANDING	311.35	,	
33-8953-03-31-1615.0000	122412	MITCHELL PAUL PIPAIN	JOINT TENANTS WITH RIGHT OF	493.58	1	
01-7998-00-53-0442.0000	11//90	TATORI PONDIA. CARR	COINT IMMENTE WITH KICHT OF	921.19		
12-8943-01-29-4931.0000	120203	SHERRILL M DRICE JR	COOK'S LANDING	1,071.38	3	
11-7000-00-02-0565 0000	117824	DAVID PRITCHARD JR.	SWAMP	24.96	5	
12-9936-00-03-5505.0000	120223	BERNICE PUGH		146.99	3	
2-8916-00-87-7299 0000	120229	JAMIE TEACHEY PYLE		276.84	Ł	
11-7090-00-07-3691 0000	116270	OHOC HOMES LLC	MILL RUN SUBDIVISION	187.92	?	
11-7090-00-17-4530.0000	116314	OHOC HOMES LLC	MILL RUN SUBDIVISION	201.79	9	
03-8971-00-97-4824-0000	122449	BRAULIO A QUEZADA	GREEN ACRES	608.54		
3-9809-00-04-2698.0000	122450	CAROL RAGAN	RIVIERA PARK	107.83	3	
2-8944-00-54-8929.0000	120244	RYAN J REESE	CREEK SIDE	435.18	3	
2-8944-00-55-7147.0000	120245	RYAN J REESE	CREEK SIDE	125.00		
2-8943-01-17-4388.0000	120246	THOMAS REESE	WHITEHALL SHORES	2,909.1	4	
1-8010-00-08-8404.0000	117335	RENEWABLE GREEN INC		92.5	2	
1-7988-00-97-1309.0000	117871	CLARENCE M. RICHARDSON, JR.		105.9	?	
3-8962-00-38-9683.0000	122484	SANDRA G RICHARDSON		290.4.	L	
3-8962-00-49-1075.0000	122485	SHELIA JANE RICHARDSON		2/3.9	±	
1-7989-04-60-1954.0000	117874	CHRISTINE RIDDICK		51.0.U	3	
1-7090-00-64-4058.0000	117875	GODFREY RIDDICK		1 465 3	2	
11-7090-00-64-6040.0000	117876	LINTON RIDDICK		1,403.3	7	
01-7998-01-06-7374.0000	117890	JASON M & JUNE E RIGGS	שמאם זו מקווואדונו	15.1	ń	
3-9809-00 17-2462.0000	117001	TODD ALLEN KIGGS	WHAPPIS LANDING PHASE 2	75.0	ň	
11-7080-00-26-6742.0000	1777660	DODEST AND TANEFUR TEMPLETON	SEARREEZE	1,104.9	5	
3-8889-00-48-7259.0000	117024	MOGEG DODGEDSON	·	637.7	9	
11 7000 04 00 5714 0000	117927	DANTELLE ROCHELLE ROHDE	WEBB	11.8	1.	
01-7000-04-00-5714.0000	117928	DANTELLE ROCHELLE ROHDE		248.3	7	
71-7080-00-53-1141 0000	117933	EDWARD A ROSA SR		849.2	3	
03-0000-00-33-1141.0000	122686	THOMAS ROSE JR	EDGEWATER	136.9	8	
03-8899-00-75-0584 0000	122690	NORMA MIRIAM NESTOR ROSS ET AL	HEIRS: NORMA ROSS, MICHAEL,	120.4	3	
02-8946-03-20-5782 0000	120337	ERIN BELL SALMON	BOUNDARY DIVISION FOR MICHAE	L 6.0	1	
03-8953-04-80-7999.0000	122707	PHILIP ROBERTSON SANDERLIN		594.0	9	
03-8964-00-73-5017.0000	122726	ARELIA BERNITA SAWYER	C.S. SAWYER	157.0	0	
01-7998-01-17-7997.0000	117979	CECIL SAWYER JR.		621.5	3	
01-8907-00-16-5699.0000	117993	ELLEN FAYE SAWYER	i ma amurar n	435.7	3	
01-8908-00-30-2770.1000	118006	FRANK & KIMBERLY SAWYER	LEASEHOLD	483.3	4	
01-7090-00-95-5262.0000	118010	JOHN F. SAWYER HEIRS		2 276 0	* >	
2-8944-00-75-7172.0000	120407	KIM SAWYER	ALCO TOW 76	1 613 4	7	
03-8953-03-12-3791.0000	122743	ALMBERLISE SAWIER	DEMAINDED INTEREST TO DONALI	1,013.4	4	
01-8907-00-16-8511.0000	118017	DOLVAL DOUBD SYMALD	ELTON & HIDY SAWYER CONVEYED	576.4	ŝ	
03-8953-00-38-5803.0000	122755	C E CAMPED AWIER	EDION & CODI SAWISK CONVETES	1.171.9	8	
03-8943-04-92-6951.0000	118027	TOM I. E DATRICTA SAWYER		454.7	5	
02-0052-02-22-1156 0000	120936	JOSEPH M SCOTT	TAYLOR'S BEACH LANDING	1,633.5	3	
03-0303-03-23-1130.0000	122781	SRAMARK INC.	CAMDEN POINT SHORES	185.1	4	
01-7090-00-43-2002.0000	118059	JUDY FAYE SENTERS		454.3	0	
01-7080-00-52-4545.0000	118060	JUDY FAYE SENTERS		347.8	7	
03-8963-00-32-4413.0000	122787	RUDOLPH C. & REGINA M. SEYMORE	FEREBEE	478.7	7	
02-8934-01-29-4617.0000	120465	JAMES B. SEYMOUR ETAL	ETAL=CHARLES B. SEYMOUR, JOS	AN 916.7	9	
03-8961-00-58-9554.0000	121629	GEORGE SHAFRANOV	·	213.0	8	
03-8961-00-68-4183 0000	121628	GEORGE SHAFRANOV		693.4	.5	

ACS Tax System 03/30/2020 15:42:15		Update Lien F	ee	CAMDEN COUNTY TC330U	PAGE	1
Parcel#	Taxbill#	Update Lien F  Owner  GERORE SHAW HEIRS GERORE SHAW HEIRS LICISE S. SHERMAN ELOISE S. SHERMAN ELOISE S. SHERMAN ELOISE S. SHERMAN HILTON SHOFFEITT ED SIVELLIS HEIRS CLARINE SMALL ACHRISTOPHER D. SMITH LEPAMELA SMITH LEPAMELA SMITH PAMELA SMITH SUSAN M SMITH MELINDA STEVEN SPRING LOTUS LLC FRANKLIN DELNOR SPRUILL ANGELITA STEELEN MARKIT ALLOR STEUEN MARKIT M STEELEN MARKIT M STEELEN MARKIT M STEELEN MARKIT M STEELEN STONEBERLAR COMMERCIAL FINANCE STONEBERLAR COMMERCIAL FINANCE BUELL WATSON STUMAT ACCENTIAL COMMERCIAL BUELL MATSON STUMAT ACCENTIAL BUELL MATSON BUELL BUELL MATSON BUELL BUELL MATSON BUELL BUELL MATSON	Legal-Desc	Principal Tax		
02-8954-00-97-4350.0000	120474	GEORGE SHAW HEIRS		68.15		
03-8954-00-92-8817.0000	122810	ELOISE S.SHERMAN		1,590.83		
03-8964-00-03-1161.0000	122811	ELOISE S.SHERMAN	GINOPETER PRACT	501 56		
01-7969-00-64-7728.0000	118069	MILTON SHOFFEITT	Shoffini iraci	286 16		
02-8935-02-75-0867.0000	120491	ED SIABURIS URING		259.08		
J1-7989-04-60-2157.0000	110000	AIMA C CUADITE CMITTU		2.55	,	
71-7998-00-02-0294.0000	117764	CUDICOCOUPD D SMITH		719.61		
11 7000 01 - 70 - 0012 0000	110100	TINDA W SMITH LE	IJINDA W SMITH RESERVED LE	389.2	7	
11-7988-01-38-0912.0000	120500	DAMELA SMITH	1/23/2019 THIS PARCEL IS T	THE 11.25	5	
02-8936-00-32-9326 0001	120509	PAMELA SMITH	1/23/2019 CORRECTION PER H	PLAT 85.18	3	
12-8933-02-97-9625 0000	120510	SUSAN M SMITH	WHITEHALL SHORES	387.96	5	
72-8935-02-76-3367 0000	120412	SHEREE DEBERRY SMITHSON	ALSO 245 158 US E	432.4	7	
03-8962-00-70-7529.0000	122836	MARY SNOWDEN		81.00	)	
02-8936-00-69-4985.0000	120532	JAMES R. & EMMA SPENCE		594.60	2	
02-8935-01-18-3907.0000	120535	M. H. SPENCE HEIRS	HEIRS=ESTER S. GUICE, THEI	MA 305.9	9	
03-8963-00-49-0783.0000	122849	ODESSA M. SPENCE		107.63	3	
01-7979-00-66-8603.0000	118159	MELINDA SUE SPENCER	RIDDICK	401.9	2	
01-7979-00-66-9260.0000	118160	MELINDA SUE SPENCER	RIDDICK	116.5	2	
03-9809-00-54-8280.0000	122856	RODNEY STEVEN SPIVEY &		33.3	2	
03-8899-00-16-2671.2425	122858	SPRING LOTUS LLC	EDGEWATER	2,845.6		
03-8973-00-29-2185.0000	122860	FRANKLIN DELNOR SPRUILL		2,041.1	1	
03-8961-00-69-5366.0000	122941	ANGELITA STEELE		307.5	J K	
02-8944-00-69-9950.0000	120570	MARY G STEPHENSON		E45 4	* 2	
01-7999-03-02-2066.0000	118182	JERRY ADAM STEVENSON	WITCHINM DOWNS	863 7	á	
03-8972-00-34-4293.0000	122975	MANETTE K. SILCALES	WICKHAM DOWNS	443 2	7	
01-7999-00-89-3197-0000	110100	DODNEY MAYNE CHOKIEV		127.6	7	
02-8935-01-08-9626.0000	116756	GTONEDDIAD COMMERCIAL RINANCE		1.131.8	i	
01-8929-00-06-2932.0000	116757	GTONEDRIAD COMMERCIAL FINANCE		5,798.7	4	
01-8929-00-34-2503.0000	110151	CTONERRIAD COMMERCIAL FINANCE	ALSO 122 & 134 BRUIN DR.	235.5	3	
02-8929-00-91-05/9.0000	122082	BITELL & TAMMY STILART	EDGEWATER	10.4	3	
03-8899-00-07-3054-0000	122983	BURLL WATSON STUART		19.7	9	
02-8926-00-23-2073.0000	120592	ARCENIA B STUMM	BELL FARM ESTATES	1,713.7	6	
02-8943-01-47-2163 0000	120593	ARCENIA B STUMM	TREASURE POINT WATERFRONT	672.6	4	
03-8971-00-47-4971.0000	122994	TERESA R SWINSON LE	REMAINDER INTEREST TO JOE	YS 1,046.9	1	
03-8962-00-55-2255.0000	122996	VERNON L. & EDITH W. SYLVESTER		1,475.4	1	
03-8973-00-22-3033.0000	123000	TAYLOR LEIGH PROPERTIES LLC		2,660.1	4	
01-7979-00-82-7582.0000	118247	BERTIE TAYLOR HEIRS	SPENCE	89.8	6	
01-7989-03-41-4179.0000	118248	BERTIE TAYLOR HEIRS		124.2	9	
01-7989-03-41-6257.0000	118249	BERTIE TAYLOR HEIRS		122.3	9	
02-8955-00-07-5604.0000	120635	WINZOLA TAYLOR	IIDMON MD 2 OM	124.6	2 1	
02-8935-01-08-3259.0000	120636	RAMONA & MICHAEL TAZEWELL	UPTON TRACT	268.I	4	
03-8980-00-84-0931.0000	123012	CARL TEUSCHER	DOGWOOD	8.1	4	
03-8980-00-84-1828.0000	123013	CARL IBUDGRER	DOGROOD	8 1	ັ້ <u>ວ</u>	
03-8980-00-84-2825.0000	123014	CARL INUSCRER	DOGMOOD	0.1 R 1	ĩ	
03-8980-00-84-4800.0000	123015	WDACK I METTECHED	DOGMOOD	8 1	4	
03-8980-00-84-8697.0000	123016	MDAGY I MUNICIUED	DOGMOOD	8 1	3	
03-8980-00-84-9694.0000	123017	MUNCA I MELICORES	DOGWOOD	9.7	7	
03-8980-00-94-0592.0000	123018	TRACI II IEOGCIER	DOGWOOD	9.0	Ś	
03-6360-00-94-1563.0000	123019	TANCI II IBUSCIBA	DOGWOOD	9.0	š	
03-8980-00-94-2506.0000	123020	TRACI II IBUSCHER	DOGMOOD	5.7	Ĕ	

ACS Tax System 03/30/2020 15:42:15		Update Lien F	CAM se T	DEN COUNTY C330U	PAGE	1.
Parcel#	Taxbill#	Owner	Legal-Desc	Principal Tax	:	
03-8972-00-23-4364.0000 03-8962-00-43-8770.0000 03-7989-04-50-7296.0000	123022 123033 118284 123039	Update Lien Forman My M THATCH BARBARA THORNTON HERBERT TILLERY AUDDEY TILLETT JUDGINALD TILLETT JUDGINALD TILLETT JUDGINALD TILLETT JUDGINALD TILLETT JUDGINALD TILLETT JUDGINALD TRAFTON BRIDGID D & JUNIURS STATHA TOXEY BRADFORD TRAFTON BONNIE BORDEN TUCKER CHARLES TURNER CLARENCE D. TURNER TOR CHARLES TURNER CLARENCE D. TURNER TEAL FRANCES TURNER KIRLY DANDELL GERALDINE WALKER (GRANT) LARIY WALKER ETAL LEMUEL WALKER TORNER KIRLY D WALKER EDWIN FLETCHER WARD BRUGE TIMOTHY WARREN CLARENCE & CHERYL WEAVER EDWIN FLETCHER WARD BRUGE THOOTHY WARREN CLARENCE & CHERYL WEAVER LARRY WELDON LARRY HORDEN WANDA HOLLS BEALD HERS PEARL WESLEY HEIRS JOHN & RAMONA WEST PEARL WESLEY HEIRS JOHN & RAMONA WEST WHARPS LANDING PROPERTY OWNERS WARFS LANDING PROPERTY OWNERS WHARPS LANDING PROPERTY OWNERS WARPS LANDING PROPERTY OWNERS W	DB 85-333 TENANCY BY THE ENTI	91.85 R 326.22 49.12 248.36		
02-8936-00-81-9147.0000	120678	JUDITH TILLETT HEIRS	COMMOR	672.32		
02-8935-01-18-9593.0000	118294	EDWARD I TORRORG	BUCK ISLAND	554.12		
33-8953-04-90-5486.0000	123044	STATHA TOXEY	DOCK IDIAND	775.01		
02-8926-00-58-2200.0000	120685	BRADFORD TRAFTON		5.32		
02-8936-00-00-8926.0000	120688	BRIDGID D & JUNIOUS O TRAFTON	PORTNSON	1.216.12		
02-8926-00-91-3863.0000	120695	JUNIOUS ONEAL TRAFTON	ROBINDON	270.32		
02-8965-00-25-0813.0000	120709	BONNIE BORDEN TUCKER	NATHAN TUCKER DECEASED	652.56		
01-7989-04-60-0149.0000	118303	CHARLES TURNER		483.09		
01-7091-00-64-6569.0000	118305	PRANCES D. TURNER UK.		300.30	í	
01-7999-00-95-3587.0000	118310	WALTER TURNER HEIRS	SWAMP	290.07	,	
01-7989-03-30-8984.0000	118312	WILLIE LAVERNE TURNER		967.01	,	
01-7989-04-62-8071.0000	118340	KIRBY D WADDELL		441.U		
01-7999-00-89-9494.0000	118347	LARRY WALKER ETAL	BATTLEGROUND	470.61	Ĺ	
01-7998-00-55-3092.0000	118352	LEMUEL WALKER JR.		656.61	L	
01-7989-04-60-3659.0000	118354	LEWIS & BARBARA WALKER	DDA D CIDILLY Y II	292.58	3	
01-7999-00-68-6442.0000	118355	NELLIE WALKER	TARKINGTON	480.75	5	
03-8943-02-65-7700.0000	123089	BRUCE TIMOTHY WARREN	133 COOKS LANDING HOME ALSO	6,565.85	5	
02-8926-00-79-5385.0000	120784	CLARENCE & CHERYL WEAVER		898.84	<u>t</u>	
01-7988-00-88-1334.0000	118377	JOHN WEAVER JR.	WOODS	250.5 134 66	, 5	
03-8899-00-36-2719.0000	123105	LARRY WELDON	HONEYSUCKLE	25.10	ś	
03-8899-00-36-2940.0000	123107	LARRY WELDON	HONEYSUCKLE	25.15	5	
03-8899-00-36-4664.0000	123108	LARRY WELDON	HONEYSUCKLE	16.6	2	
03-8899-00-36-4784.0000	123110	LARRI WELDON	HONRYSUCKLE	16.6	2	
03-8899-00-36-5943.0000	123111	LARRY WELDON	HONEYSUCKLE	16.6	i	
03-8899-00-37-3258.0000	123112	LARRY WELDON	HONEYSUCKLE	23.1	5	
03-8899-00-37-5072.0000	123113	LARRY WELDON	HONEYSUCKLE	16.6	2	
03-9809-00-23-4988.0000	123116	WANDA H WELLS	ALSO LOT 14 SAN MARCO	1,267.0	2	
03-9809-00-23-6923.0000	123117	WANDA H WELLS	SAN MARCO	39.6	9	
03-8962-00-51-9250.0000	123119	PEARL WESLEY HELKS	MH OWNED BY TAMES D FORRES	173 4	3	
01-7999-00-78-4575 0000	118398	JOHN & RAMONA WEST	MI OWNED DI CAMES D. PORDES	1,277.7	6	
03-8953-00-93-8204.0000	123130	ARISTOTELES AARON ATLAS WHALEN		134.6	5	
01-7080-00-16-3679.0000	118400	WHARFS LANDING PROPERTY OWNERS	POND	2.3	3	
01-7080-00-16-7195.0000	118401	WHARPS LANDING PROPERTY OWNERS	WHARF'S LANDING-OPEN SPACE	4.5 5.4	5	
01-7080-00-27-1520.0000	118403	WHARFS LANDING PROPERTY OWNERS	WHARFS LANDING-OPEN SPACE	8.3	7	
02-8944-00-68-1763.0000	120803	APRIL M WHITE	THE TAXABLE PAGE TO A DIT	1,537.6	5	
02-8945-00-57-8042.0000	120813	LETITIA BOGUES WHITE ETAL	ETAL=LUTHER BOGUES JR. & ELI	2. 182.8	7	
03-8953-03-04-8453 0000	123145	SARA ELIZABETH WHITE		927.7	á	
02-8945-00-58-2869.0000	120827	ROBERT EUGENE WHITTLEY		1.028.5	8	

ACS Tax System 03/30/2020 15:42:15		Update Lien F	ee	CAMDEN COUNTY TC330U	PAGE	12
Parcel#	Taxbill#	Owner	Legal-Desc	Principal Ta	x	
01-7090-00-27-5624.0000 02-8955-00-24-1489.0000 02-8955-00-23-4491.0000 02-8955-00-32-4491.0000 02-8955-00-68-1342.0001 02-8955-00-91-5876.0000 03-8965-00-91-5876.0000 03-8965-00-70-7600.0000 01-7988-00-14-2111.0000 02-8955-00-03-974.0000	118449 120840 120841 120842 120843 120844 123181 120846 118463	ANGELA LEIGH WILLIAMS ET AL JAMES R. WILLIAMS JORICE WILLIAMS JORICE WILLIAMS MARY B. WILLIAMS DDESSA S WILLIAMS	HEIRS: ANGELA LEIGH 1/2 UND. INTEREST 3/4 UND. INT.	72.0 62.2 242.3 19.6 679.5 154.9 1,910.2 34.8	7 19 9 6 2 5 6 1	
03-8980-00-61-1968.0000 02-8926-00-69-8629.0000 02-8926-00-79-2502.0000 02-8926-00-79-2502.0000 01-7989-04-61-5760.0000 01-7989-04-61-5760.0000 03-9809-00-53-4358.0000 02-8924-00-50-3437.0000 ** GRAND TOTALS ** 601 Parcels update	123209 120869 120870 120872 118495 118520 123236 120914	WILLIAMSBURG VACATION JOHNNIE WILSON JOHNNIE WILSON JOHNNIE WILSON JOHNNIE WILSON KEVIN E WESTER KEVIN E WORDEN WILLIAM G, YATES CAROL YEAGER, MARY ANN BECKETT	1/2 INTEREST THE POINT	49.6 122.2 110.5 89.7 146.2 1,180.8 53.6 6.3 301,430.1	9 3 0 9 6 8 5	

D. Ordinance 2020-02-01 Rezoning Application for Clarann Mansfield

Motion that the requested zoning change is consistent with both the CAMA and Comprehensive Future Land Use Maps that reflect allowing higher density residential development in targeted areas of the County.

RESULT: PASSED [4-0]
MOVER: Ross Munro

AYES: White, Munro, Krainiak, Meiggs


**ABSENT:** Riggs

Motion to approve Ordinance 2020-02-01 Rezoning Application (UDO 2020-01-16) to rezone one acre (house lot) of the 18 acres tract from Working Lands to Suburban Residential.

RESULT: PASSED [4-0]
MOVER: Ross Munro

AYES: White, Munro, Krainiak, Meiggs

**ABSENT:** Riggs



penalty may be recovered by the county in a civil action in the nature of debt. A civil penalty may not be appealed to the Board of Adjustment if the offender was sent a final notice of violation in accordance with Article 151,568 and did not take an appeal to the Board of Adjustment within the prescribed time.

3. This Ordinance may also be enforced by any appropriate equitable action.

4. Each day that any violation continues after notification by the administrator that such violation exists shall be considered a separate offense for purposes of the penalties and remedies specified in this section.

5. Any one, all or any combination of the foregoing penalties and remedies may be used to enforce this Ordinance.

Article IV. Severability

If any language in this Ordinance is found to be invalid by a court of competent jurisdiction or other entity having such legal authority, then only the specific language held to be invalid shall be affected and all other language shall be in full force and effect.

Article V. Effective Date

This Ordinance is effective upon adoption.

Adopted by the Board of Commissioners for the County of Camden this 6th day of April, 2020.

ATTEST:

\*\*Camden County Board of Commissioners\*\*

Clerk to the Board of Commissioners\*\*

Clerk to the Board of Commissioners\*\*

## ITEM 6. BOARD APPOINTMENTS

- A. Tourism Development Authority
  - Kayla Eller & Jeff Onley (appointments)
  - Donald Doughman (reappointment)
- B. Parks & Recreation Advisory Board
  - Rhiana Srebro (reappointment)

## Motion to approve the Board Appointments as presented.

RESULT: PASSED [4-0]
MOVER: Ross Munro

AYES: White, Munro, Krainiak, Meiggs

**ABSENT:** Riggs

#### ITEM 7. CONSENT AGENDA

- 1. BOC Meeting Minutes March 2, 2020
- 2. Budget Amendments

## 2019-20-BA015 CAMDEN COUNTY BUDGET AMENDMENT

BE IT ORDAINED by the Governing Board of the County of Camden, North Carolina that the following amendment be made to the annual budget ordinance for the fiscal year ending June 30, 2020.

Section 1. To amend the General Fund as follows:

		AMO	UNT
ACCT NUMBER	DESCRIPTION OF ACCT	INCREASE	DECREASE
Revenues 10330510-402003	LESO Disposal Revenue	\$55,000	
Expenses 105100-557003	LESO Property Expense	\$55,000	

This Budget Amendment is made to appropriate funds for the increased LESO sales to the expenses to be spent on Sheriff expenses.

This will result in no change to the Contingency of the General Fund.

Balance in Contingency \$40,000.00

Section 2. Copies of this budget amendment shall be furnished to the Clerk to the Governing Board and to the Budget Officer and the Finance Officer for their direction. Adopted this 6<sup>th</sup> day of April, 2020.

Karlin M. Davis

Clerk to Board of Commissioners

Tourlin, to
Chairman, Board of Commissioners

2019-20-BA016 CAMDEN COUNTY BUDGET AMENDMENT

BE IT ORDAINED by the Governing Board of the County of Camden, North Carolina that the following amendment be made to the annual budget ordinance for the fiscal year ending June 30, 2020.

Section 1. To amend the General Fund as follows:

 ACCT NUMBER
 DESCRIPTION OF ACCT
 INCREASE
 DECREASE

 Revenues
 40330530-402002
 Insurance Proceeds
 \$7,967.73
 \*\*

 Expenses
 403300-599300
 Insurance Loss Damages
 \$7,967.73
 \*\*

This Budget Amendment is made to appropriate funds as a carryover from last budget year for the South Camden Fire Department.

This will result in no change to the Contingency of the General Fund.

Balance in Contingency \$40,000.00

Section 2. Copies of this budget amendment shall be furnished to the Clerk to the Governing Board and to the Budget Officer and the Finance Officer for their direction. Adopted this 6th day of April, 2020.

Tombelit

Clerk to Board of Commissioners

k to Board of Commissioners Chairman, Board of Commissioners

## 2019-20-BA017 CAMDEN COUNTY BUDGET AMENDMENT

BE IT ORDAINED by the Governing Board of the County of Camden, North Carolina that the following amendment be made to the annual budget ordinance for the fiscal year ending June 30, 2020.

Section 1. To amend the General Fund as follows:

		AMOUNT
ACCT NUMBER	DESCRIPTION OF ACCT	INCREASE DECREASE
Revenues		
52330610-434848	LIEAP Revenue	\$ 990
52330610-434819	Crisis Intervention	\$1,523
Expenses 528000-554321	LIEAP Expenses	\$ 990
528000-520000	Crisis Intervention	\$1,523

This Budget Amendment is made to appropriate funds to both LIEAP & Crisis Intervention for Social Services due to the State increasing the revenues.

This will result in no change to the Contingency of the General Fund.

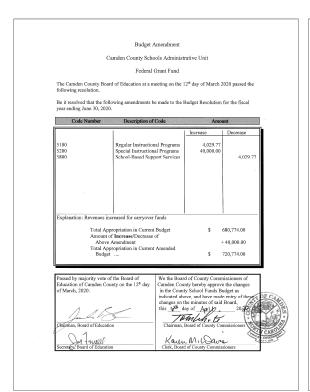
Balance in Contingency \$40,000.00

Section 2. Copies of this budget amendment shall be furnished to the Clerk to the Governing Board and to the Budget Officer and the Finance Officer for their direction. Adopted this 6<sup>th</sup> day of April, 2020.

Karen M. Davis Clerk to Board of Commissioners

Tomblet Chairman, Board of Commissioners

## 3. School Budget Amendments



BUDGET AMENDMENT March 12, 2020 3. Federal Grant Fund We have reviewed this area of the budget and find that we must transfer funds within the budget to cover staff development in various program areas. We request your approval of the following amendment. Career & Technical Ed Program
Project #20-017-150
3.5120.017.418 Comp Software & Supplies
3.5120.017.461 Pur of Non-Cap Equipment Total - Career & Technical Ed Program \$ + 0.00 3.3600.017 Revenue – Career & Tech Ed Program \$ + 0.00 B. We have reviewed this area of the budget and find that we must transfer funds within the budget. We request your approval of the following amendment. \$ + 6,000.00 + 459.00 - 4,029.77 - 2,429.23 3.3600.103 Revenue – Supportive Eff Instruction \$ + 0.00 C. We have received additional funds in the program and must increase our budget to reflect this. We request your approval of the following amendment. Children with Special Needs - Risk Project #20-114-150 3.5210.114.461 Pur of Non-Cap Equipment \$ + 37,661.00 Total - Children with Special Needs - Risk \$ + 37,661.00

BUDGET AMENDMENT Federal Grant Funds March 12, 2020, Page 2

3.3600.114 - Revenue - Children w/Spec. Need-Risk\$ - 37,661.00

D. We have received additional funding for this program and must increase our budget to reflect the receipt. We request your approval of the following amendment.

IDEA VI-B Special Needs Targeted Assistance Project #20-118-150 3.5210.118.163 Substitute Pay – Staff Dev 3.5210.118.196 Salary – Wksp Participant 3.5210.118.211 Emp. Soc. Sec. Costs 3.5210.118.211 Emp. Soc. Sec. Costs 3.5210.118.211 Workshop Expenses 3.5210.118.211 Workshop Expenses 3.5240.118.361 License Renewal \$ + 80.00 + 830.00 + 69.61 + 163.53 + 1,135.86 + 60.00

Total – IDEA VI-B Special Needs Targeted Assist \$ + 2,339.00 3.3600.118 Revenue – IDEA VI-B Special Needs \$ - 2,339.00

E. We have reviewed this area of the budget and find that we must transfer funds within the budget. We request your approval of the following amendment.

IDEA Targeted Assistance Project #20-119-150 3.5210.119.312 Workshop Expenses 3.5240.119.411 Instructional Supplies Total - IDEA Targeted Assistance

\$ + 800.00 \$ -<u>800.00</u> \$ + 0.00 ======

3.3600.119 Revenue – Targeted Assistance \$ + 0.00

BUDGET AMENDMENT Federal Grant Funds March 12, 2020, Page 3

Passed by majority vote of the Board of Education of Camden County on the 12<sup>th</sup> day of March, 2020.

Chairman, Board of Education

Secretary, Board of Education

Budget Amendment

Camden County Schools Administrative Unit

Capital Outlay Fund

. The Camden County Board of Education at a meeting on the  $12^{\rm th}$  day of March, 2020, passed the following resolution.

Be it resolved that the following amendments be made to the Budget Resolution for the fiscal year ending June 30, 2020.

Code Number	Description of Code	Amo	unt
		Increase	Decrease
9100	Category I Projects	379,636.99	
	Appropriation in Current Budget nt of Increase / (Decrease) of	s	452,138.97
	Amendment		+379,636.99
Total	Appropriation in Current Amended I	Budget \$	831,775.96

Passed by majority vote of the Board of Education of Camden County Schools on the  $12^{th}$  day of March 2020.

We the Board of County Commissioners of Canden County hereby approve the changes in the County School Funds Budget at sea indicated above, and have made entry of these changes in the minutes of said Board, this 'gai' day of 'Apyll' Apyll' Chafmin, Beard of County Commissioners

Chairman, Board of Education

Karen Mi Davis

BUDGET AMENDMENT March 12, 2020

4. Capital Outlay Fund

We must adjust our budget to reflect funds transferred to cover the cost of within the various projects listed and increase our revenue for a donation received. We request your approval of the following amendment.

Category I Projects 4.9150.079.526 Architect Fees - CO 4.9150.079.522 Central Office Expansion

+ 2,250.00 + 377,386.99

Total - Category I Projects

\$ +379,636.99

- 379,636.99

4.4890.079 Donation/Contribution/Private Total - Revenue

\$ - 379,636.99

Passed by majority vote of the Board of Education of Camdon County on the 12th day of March, 2020.

Chairman, Board of Education

#### Budget Amendment

#### Camden County Schools Administrative Unit

#### Local Current Expense Fund

The Camden County Board of Education at a meeting on the 12th day of March, 2020 passed the following resolution.

Be it resolved that the following amendments be made to the Budget Resolution for the fiscal year ending June 30,2020.

Code N	umber	Description of Code	Amou	int
5100 8100		Regular Instructional Programs ayments to Other Gov. Units	29,000.00	Decrease 29,000.00
Explanation:	Amount of In Above An	priation in Current Amended		918,131.00 .00 !18,131.00

Passed by majority vote of the Board of Education of Camden County Commissioners of Camden County on the 12<sup>th</sup> day of March 2020.

We the Board of County Commissioners of Camden County hereby approve the changes in the County School Flush Budget as indicated above, and have made entry of these changes on the minutes of said Board, this which day of April 2020.

OR John Sport of Education

Secretary, Board of County Commissioners

Clark, Board of County Commissioners

Clark, Board of County Commissioners

Clark, Board of County Commissioners

Camden County Education

OF County Commissioners

Camden County Education

OF County Commissioners

OF County County County Commissioners

OF County Count

#### BUDGET AMENDMENT March 12, 2020

#### 2. Local Current Expense Fund

We have reviewed this program area and must increase this area of the budget to cover the cost of funds that are required to be transferred to charter schools for funding. We request your approval of the following amendment.

 Charter School Funding
 2.8100.036.717 Transfer to Charter Schools
 \$ + 29,000.00

 Total – Charter School Funding
 \$ + 29,000.00

We have reviewed this area of the budget and must transfer fund to other program areas to cover the cost of charter school funding requirements. We request your approval of the following amendment.

 Additional Pay
 2.5110.911.181
 Supplementary Pay
 \$ - 29,000.00

 Total – Additional Pay
 \$ - 29,000.00

Passed by majority vote of the Board of Education of Camden County on the 12<sup>th</sup> day of March, 2020.

Chairman, Board of Education
Secretary, Board of Education

#### Budget Amendment

#### Camden County Schools Administrative Unit

State Public School Fund

The Camden County Board of Education at a meeting on the  $12^{\rm th}$  day of March 2020 passed the following resolution.

Be it resolved that the following amendments be made to the Budget Resolution for the fiscal year ending June 30,2020.

Code Number	Description of Code	Amou	ınt
		Increase	Decrease
5100 5200 5400 6550	Regular Instructional Programs Special Instructional Programs School Leadership Operational Support Services	42,999.00 9,527.00 1,076.50 127,085.00	
Amount Abov	opropriation in Current Budget of Increase/Decrease of e Amendment propriation in Current Amended at		308,505.00 180,687.50 489,192.50



#### BUDGET AMENDMENT March 12, 2020

#### 1. State Public School Fund

We have reviewed this allotment area and find that we must transfer funds to cover benefits within the program. We request your approval of the following amendment.

 Career and Technical Edu - Months

 1.5120.013.217 Salary – Teacher
 \$ 3.03.020.01

 1.520.013.217 Elmp Rosc Costs
 2,314.00

 1.5120.013.217 Emp Rebrisment Costs
 5,5970.00

 1.5120.013.218 Emp Hosp Ins Costs
 3,219.00

 Total – Career and Technical Edu - Months
 \$ 41,823.00

B. We have reviewed this allotment and must transfer funds within the allotment to meet the needs of the program. We request your approval of the following amendment.

C. We have received an allotment for this program area and must increase our budget to reflect the adjustment. We request your approval of this amendment.

D. We have received an allotment for this program area and must increase our budget to reflect the adjustment. We request your approval of this amendment.

BUDGET AMENDMENT State Public School Fund March 12, 2020, Page 2

Test Result Bonus-(AP/IB, CTE, Principal) 1.5110.048.180 Bonus Pay 1.5260.048.180 Bonus Pay 1.5260.048.211 Emp. Soc. Sec. Costs + 3473.00 + 8,850.00 + 677.00 + 677.00 + 1,000.00 + 76.50 1.5410.048.180 Bonus Pay 1.5410.048.211 Emp. Soc. Sec. Costs

Total – Test Result Bonus-(AP/IB, CTE, Principal) \$ + 14,076.50

We have received our adjusted allotment and must increase our budget. We request your approval of the following amendment.

approval of the following amendment.

Transportation of Pupils
1,6550.056.175.Salary – Trans Personnel
1,6550.056.175.Salary – Driver
1,6550.056.211.Emp. Soc. Sec. Costs
1,6550.056.211.Emp. Soc. Sec. Costs
1,6550.056.312.Workshop Expenses
1,6550.056.312.Workshop Expenses
1,6550.056.312.Workshop Expenses
1,6550.056.32.Cort. Rep & Maint – Equip
1,6550.056.422.Vehicle Repair Parts
1,6550.056.423.Gas/Disself-Luel
1,6550.056.423.Gas/Disself-Luel
1,6550.056.425.Tires & Tubes
1,6550.056.21.Tires & Tubes \$ + 21,009.00 + 53,561.00 + 6,462.00 + 15,566.00 + 1,500.00 + 1,500.00 + 1,500.00 + 2,500.00 + 3,710.00 + 2,500.00 + 1,867.00 + 11,867.00 + 911.00 + 2,500.00 Total - Transportation of Pupils \$ +127,085.00

E. We have received an allotment for this program area and must increase our budget to reflect the adjustment. We request your approval of this amendment.

 
 Early Grade Reading Proficiency
 1.5110.085.418 Computer Software & Supplies
 \$ + 1,500.00

 1.5110.085.462 Pur of Non-Cap Computer Hdwe
 \$ 9,960.00
 Total - Early Grade Reading Proficiency

F. We have reviewed this program area and must increase our budget to reflect transfers. We request your approval of the following amendment.

BUDGET AMENDMENT State Public School Fund March 12, 2020, Page 3

Textbooks & Digital Resources
1,5110,131,418,304 Computer Software & Supplies
1,5110,131,418,308 Computer Software & Supplies
1,5110,131,418,310 Computer Software & Supplies 1.5110.131.418.312 Computer Software & Supplies 1.5110.131.418.350 Computer Software & Supplies

Total - Textbooks & Digital Resources \$ + 17,160,00

3211.130 Revenue - State Textbooks \$ - 17.160.00 3100.000 Revenue – State Public School Fund \$ -163,527.50

Passed by majority vote of the Board of Education of Camden County on the 12<sup>th</sup> day of March, 2020.

Chairman, Board of Education Secretary, Board of Education

## 4. DMV Monthly Report

STATE OF NORTH CAROLINA

COUNTY OF CAMDEN

TO: The Tax Administrator of Camden County May Renewals Due 6/15/20

You are hereby authorized, empowered, and commanded to collect the taxes set forth in the tax records filed in the office of the Tax Administrator and in the tax receipts herewith fellowed to you, in the amounts and from the taxpoyers likewise interin set forth. Such taxes are hereby declared to be a first lieu upon personal property of the office. Such taxes are hereby declared to be a first lieu upon personal property of the office of country to the country of carries, and entitle you to true to all and aufficient authority to direct, and entitle you to rejy ou and self personal property of such taxpayers for and on account thereof, in accordance with the law.

SOUTH MILLS 24,472.91 COURTHOUSE 20,201.37 TOTAL 57,494.60

Witness my hand and official seal this 6th day of April 2020

Clerk to the Board of Commissioners of Camden County

How S. anderson
Tax Administrator of Camden County

## 5. Refunds Over \$100

		REFU	INDS OVER \$100.00				
ACS Tax System 3/30/20 9:12	: 07	Refunds	to be Issued by Finance Office		CAMDEN COUNTY	Page	1
Refund\$ 357.39	Remit To: FORBES, WILLARD O. 2012 STERLING POINT PORTSMOUTH	DRIVE VA 23703	Reference: 2019 R 03-8971-00-14-2206.0000 NEEDED TO BE TO OTHER BILLS	Drawer/Transaction 20200330 99 25250	Info:		
108.82	MARTIN, CHRISTOPHER 112 CAROLINA RD SOUTH MILLS	NC 27976	2019 P 0002865 overpayment	20200312 1 25226	)		
1,055.35	STANSBERRY, MATTHEW 208 MADDREY DRIVE CAMDEN	NC 27921	2019 R 02-8926-00-23-6100.0000 SHOULD HAVE BEEN LAND TRANSFER	20200330 99 25250	)		
1,521.56	Total Refunds				***		
Submitted by	Hon S. anderson, Ta		Date 3-30	-2020			
Approved by $\overline{G}$	Foll White, Chairma	Meti nn Camden Co	Date 4-6-2	10			

## 6. Vehicle Refunds Over \$100

	FEE	,2020 RÉFUNDS	OVER \$100.00					NCVTS	Pendir	ng Refund rep	ort							
Payee Name	Primary Owner	Secondary Owner	Address 1	Address 3	Refund Type	Bill#	Plate Number	Status	Transaction	Refund Description	Refund Reason	Create Date	Authorization Date	Tax	Levy	Change	Interest	Total
BECKNER, ANTHONY PENN JR	BECKNER, ANTHONY PENN JR		125 SUMMERWAY	CAMDEN, NC 27921	Proration	0049690538	SRL5220	AUTHORIZED	121450108	Refund Generated due to proration on Bill #0049690536-2019-		02/28/2020	3/6/2020 4:34:20 PM	1843	Twos Tax Tax	(\$226.99) (\$3.07)	\$0.00 \$0.00	(\$226.9 (\$3.0
OUP, JUSTIN EARL	COUP, JUSTIN EARL		382 COUNTRY CLUB RD	CAMDEN, NC 27921	Proration	0050042876	FKZ4873	AUTHORIZED	120269302	2019-0000-00 Refund Generated due	Tag Surrender	02/05/2020	2/12/2020 8:07:17 AM	1843	Tax	(\$257.22)	Refund \$0.00	(\$257.2
SAWYER,	SAWYER,	SAWYER,	2008 BEECH	SHILOH, NC	Proration	0026539103	CMX8420	AUTHORIZED	121450224	#0050042875-2019 2019-0000-00 Refund Generated due		oomanoro.	3/8/2020 4:34:20 PM	2	Tax	(\$3.48)	\$0.00 Refund	\$260.
ELTON EVERETT SR	ELTON EVERETT SR	JUDY ANN	TREE DR	27974					THE COLUMN		Surrender	02/26/2020	3/6/2020 4:34:20 PM	1843	Tax	(\$274.24) (\$3.70)	\$0.00 \$0.00 Refund	
SMITH, JANE CATHERINE	SMITH, JANE CATHERINE	SMITH, CHANCE MASTERS	472 N TROTMAN RD	CAMDEN, NC 27921	Proration	0028639938	CBL2761	AUTHORIZED	120774576	Refund Generated due	Tag Surrender	02/17/2020	3/8/2020 4:34:20 PM	1843	Tax	(\$102.71) (\$1.39)	\$0.00	(\$102.7
TURNER, VIRGIL	TURNER, VIRGIL		67 WILDCAT RD	GLASGOW, KY 42141	Proration	0048856969	CBL3035	AUTHORIZED	120686096	2019-0000-00 Refund Generated due	Tag Surrender	02/14/2020	2/17/2020 1:06:19 PM	1843	Tax	(\$132.09)		(\$132.0
JEWELL JR	JEWELL, JR							<u> </u>		#0048856969-2019- 2019-0000-00	Guileting			2	Tax	(\$1.78)	\$0.00 Refund	
	mitted b	J	io S. Anderso	n, Tax	ders Admin	ار Aistrat	or Cam	nden Cou		Date 3-1								

## 7. Pickups, Releases & Refunds

NAME	REASON	NO
Edward E Harris	Foreclosure Fees	Pick-up/22081
	\$625.27	R109668/18
Anthony Penn Beckner	Turned in plates	Pick-up/22207
	\$230.06	49690536/19
Elton Everett Sawyer, Sr.	Turned in plates	Pick-up/22212
	\$277.94	26539103/18
Ellen Suzanne Harvey	Turned in plates	Pick-up/22221
	\$320.95	52239032/19
Aaron T. Wood	Military Exempt	Pick-up/22228
	\$118.30	P17242/19

### 8. Tax Collection Report

Day	Amount	JANUARY Amount	Name of Account	Deposits	Intern
Day	S	S	Ivame of Account	S	S
2	S 82,321.07	.,	\$322.46 - Refund	S 82,321,07	
	\$ 80,026,83		\$331.53 - Refund	\$ 80,026.83	
3	124,328.15		\$170,95 - Refund	\$ 124,328.15	
6	158,622.36		\$2,109.25 - Refund - \$2.09-Over	\$ 158,622.36	
	29,931.33		\$28.82 - Refund	S 29,931.33	
	258,054.57		\$7,443.68 - Refund	S 258,054.57	
	34,594.07		\$1,384.02 - Refund		34,594
7	15,171.63		\$0,56 - Refund / \$9,98 - Over	S 15,171.63	
8	13,090.81			\$ 13,090.81 \$ 32,867.93	_
9	32,867.93		\$168.77 - Refund - Drawer 99	\$ 32,867.93 \$ -	
10	117,685,43		\$2,914,68 - Refund	\$ 117,685.43	
13	59,727,36		\$0.97 - Refund / \$1.00 - Over	\$ 59,727,36	
14	374.36			\$ 374,36	
15	5,049.46			S 5,049.46	
16	10,605.96			S 10,605.96	
17	10,738.92			S 10,738.92	
21	382,848.98			S 382,848.98	
22	2,531.57			\$ 2,531.57	
23	12,752.29		\$163.21 - Refund		12,752
	7,449.37			\$ 7,449.37	
24	4,119.98		\$1.53 - Refund	\$ 4,119.98 \$ 6,770.90	
27	6,770.90 208.46		S1.53 - Retund	\$ 6,770.90	208
28 28	13,675.69			S 13,675,69	200
28	702.72			S 702.72	
30	8.182.74			S 8,182,74	
31	27,570.84	-		S 27,570.84	
	2,953.01		\$0.06 - Refund		2,953
	2,511.82			\$ 2,511.82	
		NOTE:	\$331.82 -Jason Jarvis paid & refunded	S -	\$331
	\$1,505,468.61	s -		\$1,454,960.78	\$ 50,839.
Total Deposits	\$1,505,468.61			\$1,505,800.43	
and PSN	1,				
			0 - for info only, fees were paid to l	PSN	
	\$ (15,312.31)				
	\$ (13.07)	Over			
	\$ -	Shortage			
	\$ 331.82	Adjustment			
	\$1,490,475.05			1	1

Day	Amount	FEBRUAL Amount	Name of Account	Deposits	Internet
Day	S	Amount S	Name of Account	S	S
3	S 9,458.63			\$ 9,458.63	
4	4,281.12			4,281.12	
5	1,870.45		\$4.01 - Refund	1,870.45	
6	5,175.70		Octor - Includes	5,175.70	
7	6,112.66			6,112.66	
10	8,775.81			8,775.81	
11	2,036.71			2,036.71	
12	5,855,81			5,855.81	
13	11,419.96			11,419.96	
14	11,168,54			11,168.54	
17	5,272.38			1,	5,272.3
	9,264.49			9,264,49	
18	2,734,49			2,734.49	
19	615.00		\$2.63 - Refund	615.00	
20	4,073.10			4,073.10	
21	5,111.91			5,111.91	
24	8,302.00			8,302.00	
25	4,350.61			4,350.61	
26	7,122.60			7,122.60	
	4,592.31		S.73 over	4,592.31	
27	6,142.61			6,142.61	
28	18,296.79			18,296.79	
	4,213.78		S16.03 - Refund	4,213.78	
	2,183.90				2,183.9
-					
	S 148,431,36	S -		\$ 140,975.08	\$ 7,456.28
	5 148,431.36	3 -		3 140,975.08	3 /,450.20
Total Deposits	S 148,431.36			\$ 148,431.36	
and PSN	3 146,431.36			3 140,431.30	
and PSN					-
		DEN Charles 59 6	0 - for info only, fees were paid to	DEN	
	\$ (23.40)		- 101 mile omy, rees were pain to	1300	
	\$ (23.40)	Over			
	s -	Shortage			
	s -	Adjustment			
Grand Total	\$ 148,407.96				
Submitted by	Him S	ardewon	Date: 3-4-2010	>	

## Motion to approve the Consent Agenda as presented.

RESULT: PASSED [4-0]
MOVER: Randy Krainiak

**AYES:** White, Munro, Krainiak, Meiggs

**ABSENT:** Riggs

## ITEM 8. COUNTY MANAGER'S REPORT

County Manager Ken Bowman presented the following report:

- Due to the COVID-19 virus a local State of Emergency was issued for Camden, Pasquotank and the City of Elizabeth City effective 8:00 AM on March 17, 2020.
  - As of April 6<sup>th</sup>, NC had 40,726 tests completed; 2870 positive cases; 33 deaths; 270 hospitalized; number of counties with a positive case 89.
  - As of April 4<sup>th</sup>, the CDC recommends the use of cloth face coverings in community settings to help reduce the spread of COVID-19.
  - A request for donations of Personal Protective Equipment (PPE) from private businesses and the public was posted on Facebook on March 26<sup>th</sup>. Sentara Albemarle Medical Center and other healthcare agencies are still in need of gloves, gowns, Tyvek suites, N-95 masks, hand sanitizer, disinfectant products, etc. If you can donate please contact the Emergency Management Office at 200 E. Colonia Avenue in Elizabeth City; 252-335-4444.
- County Departments Modified Work Schedules
  - ➤ Currently all Camden County offices are being staffed using a modified work schedule through April 30<sup>th</sup>, at which time the schedules will be reevaluated.

- > If anyone needs to speak to a staff member please call that department and make arrangements.
- BOC Budget Work Session April 29th; 2:00 PM
- Next BOC Regular Meeting May 4<sup>th</sup>; 7:00 PM This meeting will be streamed live. Visit the county web site for instructions on how to access the meeting and submit public comments.
- Be safe
- The Spring/Summer issue of the Citizens News has been published. Thank you to Mrs. Brenda Bowman, editor.
- Friday, April 10<sup>th</sup> County Offices will be closed in observance of Good Friday.

## ITEM 9. COMMISSIONERS' REPORTS

Commissioner Randy Krainiak announced that the Camden Heritage Festival has been rescheduled to September 12, 2020. Everyone is encouraged to attend.

Chairman Tom White encouraged everyone to stay vigilant, even though Camden County has no lab-confirmed reported cases of COVID-19 at this point.

## ITEM 10. INFORMATION, REPORTS & MINUTES FROM OTHER AGENCIES

The following was provided to the Board for information purposes:

- A. Register of Deeds Report
- B. Library Report

ITEM 11.	OTHER MATTERS

## ITEM 12. ADJOURN

None.

There being no further matters for discussion Chairman White called for a motion to adjourn.

RESULT: PASSED [4-0]
MOVER: Garry Meiggs
AYES: White, Riggs, Munro, Krainiak

**ABSENT:** Riggs

Chairman White adjourned the meeting at 7:33 PM.	ATTEST:
Tom White, Chairman	Karen M. Davis
Camden County Board of Commissioners	Clerk to the Board of Commissioners